Aberfeldy Community Council

Number of Core Paths: 20 Length of Core Paths: 40 km

CP Code	RoW Code	Description of Path	Length (km)	Grid Ref
AFDY/1	12/1	Old Crieff Road, Moness Cottages to Pitilie.	1.0	NN865487
AFDY/4	12/4	Moness Avenue to A826 Crieff Road.	0.3	NN857487
AFDY/5	12/5	A827 Kenmore Road along Tay River bank to B846 Tay Bridge.	0.6	NN850490
AFDY/7	12/7	Old Road from the A827 at Distillery to A826 at Pitilie, via Mains of Murthly.	2.3	NN869490
AFDY/101		Golf Course path: Tayside Place to Caravan site.	0.9	NN857494
AFDY/102		Birks of Aberfeldy: western path from A826 to Urlar Road. Rob Roy Way.	1.8	NN852479
AFDY/103		Birks of Aberfeldy: eastern path, linking to western path at big bridge and upper bridge. Rob Roy Way.	1.7	NN853478
AFDY/105		Duniskiag to Urlar Road. Rob Roy Way Alternative.	1.2	NN845477
AFDY/106		Queens Drive, Tullichuil to Urlar Road via Duniskiag. Rob Roy Way Alternative.	5.2	NN831477
AFDY/107		Queens Drive, Tombuie Cottage to Tullichuil. Rob Roy Way Alternative.	1.9	NN802465
AFDY/110		Old Crieff Road to AFDY/7 via Borlick.	0.9	NN864490
AFDY/111		Dun Hill path, A826 opposite Moness resort, via Tyndum, to summit.	2.0	NN860480
AFDY/112		Craig Formal Forest Roads via Loch Hoil, loop from A826.	10.3	NN867452
AFDY/113		Craig Formal Forest Roads: Cochill Burn to Elrig Mhor, linking at both ends to AFDY/112.	3.7	NN872454

CP Code	RoW Description of Path Code	Length (km)	Grid Ref
AFDY/115	Little Ballinluig to Aberfeldy by old railway and riverside. Rob Roy Way.	1.6	NN871502
AFDY/117	Birks of Aberfeldy lower path. Rob Roy Way.	0.4	NN855488
AFDY/118	A827 at Croftmoraig, to Tullichuil.	1.3	NN802472
AFDY/119	Footway beside A827, Caravan Site to Cemetery. Rob Roy Way.	0.7	NN864495
AFDY/120	Link from Birks of Aberfeldy lower path to A826 via Burns Brae.	0.3	NN855488
AFDY/125	A827 by Duireaskin to Griffin Forest.	1.9	NN879499



Abernethy & District Community Council

Number of Core Paths: 22 Length of Core Paths: 34 km

CP Code	RoW Code	Description of Path	Length (km)	Grid Ref
ABNY/1	40/1	Old Ferry Road: Station Road at Clunie Street to Jamesfield Road, south of Ferryfield of Carpow.	1.8	NO192172
ABNY/6	40/6	A913 at Gavney Brae to Winnybank, Fife, via Bloomfield.	1.2	NO212171
ABNY/12	40/12F	Witches Road: Main Street to Craigden access road in Abernethy Glen via Kirk Wynd.	1.5	NO188157
ABNY/14	40/14V	Rough Glen, Main Street, Abernethy to Abernethy Glen road at Quarrel Knowe.	0.8	NO186159
ABNY/22	40/22	Muchty Road: ABNY/107 to Thirl Stone & Newhill, Fife.	0.4	NO195137
ABNY/26	40/26	Coronation Road: Glentarkie Hill to Pitlour, Fife.	2.2	NO194124
ABNY/27	40/27	Rough Glen to Glenlaw Place, Den Park.	0.1	NO188161
ABNY/100		Abernethy Glen road at Quarrel Knowe to Castle Law fort via Preaching How.	0.7	NO184154
ABNY/101		Path by Ballo Burn, from Den Park & Rough Glen path to Abernethy Glen road at Quarrel Knowe.	0.8	NO187158
ABNY/102		Abernethy Glen, path from Witches Road to ABNY/101 at Quarrel Knowe.	0.4	NO187154
ABNY/103		A913 at Broadwell, Glenfoot, to Carey.	1.0	NO173162
ABNY/105		Abernethy Glen road at Glencroft to ABNY/100 at Preaching How, via Barclayfield.	4.8	NO177149
ABNY/107		Abernethy Glen road at Sawmill Wood to Seven Gates.	3.8	NO198145

CP Code	RoW Code	Description of Path	Length (km)	Grid Ref
ABNY/109		Abernethy at A912 & Station Road to Carey via Hatton.	2.2	NO180167
ABNY/111		A913 Newburgh Road west of Brandywell Road, to ABNY/107 in Abernethy Glen, via Gattaway & Turflundie.	3.3	NO192151
ABNY/112		Linking path from ABNY/12 at Loanhead to ABNY/111 via The Den.	0.4	NO193158
ABNY/115		ABNY/111 by The Den to Seven Gates via Hill of Gattaway.	2.0	NO202155
ABNY/119		Footway on A913, from A912 junction via Aberargie to minor road at Glenfoot.	1.5	NO166158
ABNY/120		Footway on A913, Abernethy Primary School to Newburgh, Fife.	3.5	NO207172
ABNY/122		A913 via Hatton Road to Hatton.	1.1	NO183166
ABNY/127		Link from A913 to Abernethy Glen road opposite Glenfoot House.	0.2	NO179158
ABNY/128		Abernethy Glen road from opposite Glenfoot House to Rough Glen path at Quarrel Knowe.	0.6	NO182156



Alyth Community Council

Number of Core Paths: 40

Length of Core Paths: 54 km

CP Code	RoW Code	Description of Path	Length (km)	Grid Ref
ALTH/1	19/1	Old Drove Road from Strathmore Terrace, Alyth, to Bamff via Whiteside.	3.1	NO232496
ALTH/2	19/2	Hill of Alyth path, linking to Cateran Trail.	1.4	NO242501
ALTH/4	19/4	B952 at Sidlaw View to bridge on Glenisla Golf Course, via Burnside.	0.7	NO255487
ALTH/6	19/6A	Springbank Road, Alyth to bridge on Glenisla Golf Course.	0.7	NO254484
ALTH/12	19/12	CateranTrail: from Bamff Wynd, Alyth to minor road at Newton of Bamff, via Hill of Alyth.	2.8	NO236498
ALTH/20	19/20	Cateran Trail: Hill Street, Alyth to B954 at Bogside.	3.1	NO247503
ALTH/41	17/30	River Ericht Path: minor road at Lochbank Farm Cottages to Kitty Swanson's Bridge.	1.6	NO226445
ALTH/51	19/12	Cateran Trail: Newton of Bamff to Inchley via Ardormie.	3.1	NO232518
ALTH/100		Losset Road from Commercial Street to ALTH/4 at Glenisla Golf Course.	0.9	NO249487
ALTH/101		Jubilee Park to ALTH/6 at Alyth Burn.	0.3	NO251484
ALTH/102		Isla Road to B954 at Alyth Golf Club House, on south side of Isla Burn.	1.1	NO255483
ALTH/103		B954 at Alyth Golf Club House to A926 near Birny Hillock.	0.5	NO262482
ALTH/104		Disused railway from A926 to old quarry, south of Birny Hillock.	0.5	NO267480
ALTH/107		Netherton to A926 via Milton of Balharry	1.9	NO256469

CP Code	RoW Code	Description of Path	Length (km)	Grid Ref
ALTH/109		St Ninian's Road, Alyth, to ALTH/152 via Muirton.	2.0	NO233477
ALTH/110		Path west from bridge on Bamff Road, north of Alyth Burn, to Den o' Alyth.	0.6	NO241486
ALTH/111		Johnshill Road to St Ninian's Road, west of High School.	0.5	NO241482
ALTH/112		Link path, Albert Street to Johnshill to St Ninian's Road path.	0.1	NO241482
ALTH/113		Johnshill Road (from Bamff Road) to ALTH/152 at South Tullyfergus.	3.0	NO231482
ALTH/115		Den o' Alyth Paths: southwest.	1.1	NO230488
ALTH/116		Den o' Alyth Paths: middle path, south of burn.	0.4	NO231487
ALTH/117		Den o' Alyth Paths: main path, north of burn and south of playground.	0.8	NO236487
ALTH/118		Den o' Alyth Paths: main path eastwards from Bridge of Tully on north side of burn.	0.8	NO230488
ALTH/119		Den o' Alyth: link to main path from middle car park.	0.2	NO231487
ALTH/120		Den o' Alyth Paths: from Bridge of Tully, south of burn (western end).	0.5	NO228488
ALTH/122		Den o' Alyth Paths: loop north of Bridge of Tully.	0.9	NO227490
ALTH/123		Old Drove Road from ALTH/1 near Strathellie Cottage to ALTH/12 south of Newton of Bamff.	1.8	NO231497

Alyth Community Council (continued)

Number of Core Paths: 40

CP Code	RoW Code	Description of Path	Length (km)	Grid Ref
ALTH/126		Cateran Trail: B954 at Incheoch Farm to Ardormie.	1.6	NO241522
ALTH/128		Kelvin to A926 (in Angus) via Inverquiech & Kirkhowe of Ruthven.	1.4	NO276495
ALTH/134		Cateran Trail: from Burnieshed of Bamff to minor road at Gauldswell Wood via Bamff.	1.9	NO222514
ALTH/138		B954 south of Todpark ALTH/107 via Overshade.	0.7	NO261468
ALTH/139		B954 at Todpark to disused railway at old quarry.	1.0	NO266475
ALTH/140		Disused railway at old quarry to minor road via Easter Jordanstone.	1.4	NO275477
ALTH/141		Disused railway from minor road east of Hallyards to Easter Jordanstone.	1.0	NO281472
ALTH/142		B954 north of Barry Hill to minor road at Shanzie.	2.4	NO268506
ALTH/146		Footway beside New Alyth Road from Bamff View to Cambridge Street.	0.5	NO244477
ALTH/147		New Alyth Road to St Ninian's Road at Westpark.	0.2	NO243479
ALTH/152		A926 at West Cairns to minor road at Forehill.	2.6	NO222474
ALTH/153		Minor road south of Burnhead to ALTH/41 at Bridgehaugh, via Boglea.	1.9	NO229446
ALTH/154		A926 at Half Way House to Hill of St Fink.	2.2	NO216469

Auchterarder & District Community Council

Number of Core Paths: 48

Length of Core Paths: 54 km

Length of Core Paths: 76 km

CP Code	RoW Code	Description of Path	Length (km)	Grid Ref
AUCH/1	27/1	Burnside & the Jubilee Walk: Abbey Road to Granny's Stone.	1.7	NN947124
AUCH/2	27/2	Provost's Walk: A824 at Strathearn House to Granny's Stone.	1.2	NN935118
AUCH/3	27/3	Bogie Braes: Western Road (A824) west of Park to Granny's Stone.	0.5	NN938121
AUCH/4	27/4	Quarry Road: Western Road (A824) east of park to Granny's Stone.	0.4	NN939122
AUCH/5	27/5	Townhead Path: A824 Townhead to Glenburn Road & Jubilee Walk.	0.6	NN941123
AUCH/6	27/6	Link to Jubilee Walk at Rossie Place	0.1	NN945123
AUCH/8	27/8	Cadgers' Yett: A823 at Glendevon to Dollar, Clacks, via Glenquey.	4.9	NN978026
AUCH/9		Corb Glen: Coulshill to B934 at Corb Bridge.	1.2	NN989087
AUCH/10	27/10	Johnny Mathies Road: Ruthven Street to Butend.	1.3	NN951119
AUCH/11	27/11	Black Road: Abbey Road to Westmill.	0.5	NN952128
AUCH/14	27/14	Upper Borland Park: Castleton Road to Tullibardine.	1.0	NN936126
AUCH/15	27/15	Lower Borland Park: Castleton Road to Tullibardine.	1.4	NN933128
AUCH/32	27/32	The Avenue, Upper Borland Park at Milmar to Stormont Cottage.	0.6	NN933128
AUCH/33	27/33	Beggarmuir Road: Townhead (A824) to Upper Borland Park east of Hospital.	0.3	NN937125
				· · · · · · · · · · · · · · · · · · ·

Auchterarder Community Council (continued)

Number of Core Paths: 48

Length of Core Paths: 76 km

CP Code	RoW Code	Description of Path	Length (km)	Grid Ref
AUCH/35	27/35	Provost's Walk, A824 to Orchil Road via golf course.	0.7	NN931118
AUCH/36	27/36	Lundies Walk, High Street to Lundies Court.	0.1	NN946129
AUCH/38	27/38	John Moirs Path, High Street to Glenburn Road.	0.3	NN943126
AUCH/39	27/39	Station Road, Auchterarder, from A9 to A823 at Gleneagles Hotel.	0.8	NN923110
AUCH/40	27/40	A823 at Castlehill Reservoir to B934, via Downhill driveway.	1.5	NO003033
AUCH/50	27/50	Link path from A824 to Provost's Walk, east of Cemetery.	0.2	NN934117
AUCH/51	29/2	B8081 at Comelyburn Farm to A823 at Gleneagles Golf Club.	1.5	NN916106
AUCH/52	29/5	The Shops, Bardrill Road to A823 at Duchally Road.	1.0	NN927088
AUCH/53	29/1	Backhills Farm to Maddy Moss & Tillicoultry, Clackmannanshire.	3.1	NN918022
AUCH/54	27/35	Orchill Road at Broomfield to Tulibardine Road.	0.1	NN932122
AUCH/55	27/8	Cadgers' Yett: A823 at Glendevon to Coulshill via Borland Glen.	5.3	NN985069
AUCH/56	27/1	Common Loan: A824 at the Feus to Abbey Road.	0.5	NN953130
AUCH/60	27/36	Lundies Walk: Ochil View to the Burnside.	0.2	NN950126
AUCH/101		B8062 at Pairney to Beld Hill at Beldhill Burn.	3.3	NN981120

CP Code	RoW Code	Description of Path	Length (km)	Grid Ref
AUCH/103		Drumtogle to River Earn via Haugh of Aberuthven.	1.8	NN980168
AUCH/106		Aberuthven to the Broom of Dalreoch via Drumtogle & Millands.	2.6	NN988163
AUCH/113		Lower Glendevon Reservoir to Backhills Farm.	4.1	NN928040
AUCH/115		The Drove Road, from BLFD/105 at Meadow Burn to St Mungo's Chapel.	3.7	NN936072
AUCH/116		New road, from A823 to the Bardrill Road at Loaninghead Lodge.	0.9	NN921096
AUCH/122		Cloan Glen path, up east bank of Cloan Burn, linking back to road.	2.2	NN966108
AUCH/123		Butend to upper Cloan Glen via Eind & Bellshill.	2.8	NN963106
AUCH/124		Link from minor road to Johnny Mathies Road at Bankhead .	0.3	NN952124
AUCH/130		Aberuthven to Nether Coul via Ruthven Water.	2.4	NN969145
AUCH/132		A824 footway Aberuthven: A9 junction to Mennieburn Road.	1.0	NN977154
AUCH/146		Reservoirs Trail: Burnfoot to Frandy via Glensherup Reservoir.	7.0	NN964044
AUCH/147		Reservoirs Trail: Glenquey to the Auchlinsky Burn.	2.7	NN990030
AUCH/150		A823 to Glensherup Reservoir via The Whittens.	1.3	NN968047

Auchterarder Community Council (continued)

Number of Core Paths: 48

Length of Core Paths: 76 km

CP Code	RoW Code	Description of Path	Length (km)	Grid Ref
AUCH/152		A823 car park to Reservoirs Trail at Glenquey House.	0.9	NN992033
AUCH/153		Castleton Road footway from Castlemains Lodge to A824 (Townhead).	0.5	NN939128
AUCH/154		Footway beside A823, Tullibardine Cottage to Gleneagles Golf Club.	0.6	NN920114
AUCH/155		Footway beside Church Road & Orchil Road, from A823 at Tullibardine Cottage to A824 junction.	1.8	NN928120
AUCH/156		Link path from The Oak Walk to Easthill Road at Easthill.	0.2	NN929126
AUCH/160		Castleton Road at Castlemains Lodge to B8062 Hunter Street.	1.6	NN942133
AUCH/165		A824 footway, Auchterarder to Aberuthven.	3.4	NN961141

Auchtergaven Community Council

Number of Core Paths: 19

Length of Core Paths: 37 km

CP Code	RoW Code	Description of Path	Length (km)	Grid Ref
AGVN/1	35/1	Little Glenshee to A822 in Strathbraan, via Aldmad Bridge.	3.6	NN978354
AGVN/7	35/7	Glen Garr path: A822 at Rumbling Bridge to Upper Obney.	4.0	NO022382
AGVN/13	35/13	Cairneyhill to Main Street at High Gable, Bankfoot.	0.1	NO067354
AGVN/14	35/14	Main Street at Carriers Entry to Bankfoot football ground, via Cross Street.	0.2	NO066354
AGVN/100		Little Glenshee to Glack, via Loch Tullybelton.	4.6	NO005349
AGVN/104		Scots Wood path: Tulliebelton Road and Tulliebelton Crescent to the Moneydie road.	1.3	NO066347
AGVN/107		Five Mile Wood access paths, South Barns to Windyedge.	1.2	NO078348
AGVN/109		Five Mile Wood circuit - west and link to AGVN/107.	2.0	NO084341
AGVN/110		Old A9 at Westwood to minor road under A9 to Bankfoot, via A9 crossing & Ardonachie.	2.2	NO075340
AGVN/111		Cairneyhill Road, Bankfoot to Gelly.	2.0	NO066366
AGVN/112		Back Mill to B867 Dunkeld Road via Mains of Airleywight.	1.8	NO057358
AGVN/113		B867 to Gelly.	0.6	NO057374
AGVN/115		Old A9 from south of East Mains to B867 at A9 junction.	1.5	NO078334

Auchtergaven Community Council (continued)

Number of Core Paths: 19 Length of Core Paths: 37 km

CP Code	RoW Code	Description of Path	Length (km)	Grid Ref
AGVN/116		Tree Seed Orchard (Tullybelton Wood) to St Brides via Balmacolly.	1.1	NO050339
AGVN/117		Coltrannie to South Barns via A9 crossing.	1.4	NO072356
AGVN/120		Gourdiehill to Saddlebrae Wood via Woodend & Blackhill.	1.1	NO031323
AGVN/121		Glenshee old quarries to Strath-head & The Glack via Moine Folaich.	6.6	NO003358
AGVN/123		Prieston Road, Bankfoot, to AGVN/112 at Byres of Airleywight.	0.8	NO061354
AGVN/124		B867 Perth Road, from Moneydie road to A9 junction.	0.8	NO072344

Blackford Community Council

Number of Core Paths: 17

Length of Core Paths: 26 km

CP Code	RoW Code	Description of Path	Length (km)	Grid Ref
BLFD/1	29/1	Blackford (Bardrill Road opposite distillery) via Glen of Kinpauch to Upper Glendevon Reservoir dam.	6.3	NN905064
BLFD/2	29/2	B8081 at Comelyburn Farm to A823 at Gleneagles Golf Club.	1.0	NN909098
BLFD/3	29/3	Danny Burn Path: Moray Street to Braco Road via Sewage Works.	0.8	NN895092
BLFD/5	29/5	The Shops, Bardrill Road to A823 at Duchally Road.	0.6	NN920086
BLFD/9	29/9	B8081 at Blackford Old Church to minor road opposite Brookfield House entrance.	0.4	NN900094
BLFD/11	29/11	Back path, St Margarets to Hillfoot, Stirling Street.	0.6	NN897089
BLFD/56	29/9	South entrance of gWest via new estate road and paths to Braco-Gleneagles Road at west end of Queens Course.	1.9	NN898103
BLFD/102		Footway, Moray Street Blackford, Danny Burn bridge to old A9 service road.	0.3	NN894087
BLFD/105		A823 west of Glenhead Farm to Lower Glendevon Reservoir via Frandy Fish Farm.	1.2	NN945048
BLFD/106		Glen Eagles path, from BLFD/105 at Meadow Burn to St Mungo's Chapel.	0.7	NN946054
BLFD/109		A9 service road linking Bardrill Road and Sheriffmuir Road.	1.0	NN888084
BLFD/111		Path north of railway track from minor road west of level crossing to Milton of Panholes.	1.4	NN895095
		of Panholes.		(a a a time va

Blackford Community Council (continued)

Number of Core Paths: 17 Length of Core Paths: 26 km

CP Code	RoW Code	Description of Path	Length (km)	Grid Ref
BLFD/113		A9 service road via Burnside, Whaick & East Biggs to Sheriffmuir road.	3.9	NN879076
BLFD/115		Footway from Hillfoot, Stirling Street to level crossing on B8081.	0.3	NN900091
BLFD/116		Path north of A9 from B8081 via service road, Longfauld & Netherton to start of Carsebreck Right of Way.	2.7	NN880086
BLFD/117		Section of minor road, linking BLFD/9 and BLFD/56.	0.2	NN899096
BLFD/118		Sheriffmuir road at East Biggs to Netherton via Tarneybackle & A9 underpass.	2.4	NN868077

Blair Atholl & Struan Community Council

Number of Core Paths: 10 Length of Core Paths: 38 km

CP Code	RoW Code	Description of Path	Length (km)	Grid Ref
BAST/5	10/5	Blair Atholl footbridge to Glen Fincastle, crossing A9.	2.0	NN871640
BAST/6	10/6	A9 to Loch Bhac via Balnansteurtach.	5.2	NN829637
BAST/10	10/10	Path along south bank of River Garry from B847 at Struan Inn to Struan Church.	0.9	NN805654
BAST/50	11/9	Loch Rannoch to Dalnaspidal (Cairngorms NP) via Annat.	4.3	NN631704
BAST/52	10/6	Old Struan, east of Easter Kindrochet, to Loch Bhac.	4.0	NN815635
BAST/124		Old road, from Old Struan east to A9 bridge over River Garry.	1.9	NN817655
BAST/136		B847 at Clachan of Struan to Struan Point.	1.2	NN797652
BAST/137		Track on north side of Loch Errochty, dam access road to end of lochside track.	6.4	NN699656
BAST/138		Blair Atholl footbridge to Balnansteurtach, crossing A9.	3.0	NN856650
BAST/144		Tom Beithe (on Tummel Bridge to Trinafour road) to B847 in Glen Errochty, via Easter Bohespic.	9.4	NN757620



Blairgowrie & Rattray Community Council

Number of Core Paths: 60 Length of Core Paths: 65 km

CP Code	RoW Code	Description of Path	Length (km)	Grid Ref
BLAI/1	17/1	Cateran Trail, Riverside Path: Lower Mill Street to Lornty Bridge.	1.5	NO175459
BLAI/2	17/2	Cuttle Burn Den Path: from Bridge of Burnhead to river.	0.3	NO177456
BLAI/4	18/4	Cateran Trail: Cochrage Muir, Middleton to Bridge of Cally.	1.9	NO146484
BLAI/5	17/5	Parkhill Walk: Drimmie Road to St Fink road via Hatton.	1.2	NO189468
BLAI/9	17/9	Cateran Trail, Knockie Path: Burnhead Road via Maryfield & Knocky Wood to Knockie.	2.5	NO169456
BLAI/13	17/13	Bluebell Wood & Ardblair Paths: Ardblair Terrace to B947 by Muirton House.	0.7	NO170438
BLAI/14	21/14	Monk Myre A923 at Ardmuir to East Myreriggs.	1.3	NO199429
BLAI/15	17/15	Meikleour Wood Walk, Stormont Crossing to Burnbank.	2.5	NO183422
BLAI/16	17/16	Golf Course Path: Golf Course Road to A984 at West Banchory via Berryhillock.	3.0	NO185417
BLAI/17	17/17	Kirklands to Drimmie Road via Countlaw.	1.1	NO186463
BLAI/21	17/21	Ardblair Path, Blair Muir Path No 1: Elm Drive to A93 north of Cemetery.	0.7	NO177440
BLAI/22	17/22	Blair Muir Path No 2: The Piggy Lane, Golf Course Road at Dunellen to Woodlands Road.	0.9	NO179436
BLAI/24	17/24	Stormont Loch Walk: Stormont Crossing to Golf Course Path via Lochside.	1.6	NO189423

CP Code	RoW Code	Description of Path	Length (km)	Grid Ref
BLAI/25	17/25	Bluebell Wood & Druidsmere Paths: A93 Perth Road at Dalmore Hotel to Whiteloch Avenue via Whiteloch.	1.1	NO170428
BLAI/27	17/27	Ardblair Path: B947 by Muirton House to A923 east of Ardblair Castle.	0.8	NO166443
BLAI/28	17/28	Old Mill Road and Kirkton Road, The Cross, Rattray to Ashgrove Road.	1.0	NO190452
BLAI/29	17/29	Ardblair Path: A93 north of Cemetery to Ardblair Path.	0.4	NO172438
BLAI/30	17/30	Loon Braes: Ashgrove Road to Kirkton Road.	0.7	NO186452
BLAI/31	17/31	Ardblair Path, Galabank Path: A923 at Galabank to Newton Street.	0.7	NO172450
BLAI/32	17/32	Path from Parkhead Road to Brucefield Road at rear of Hillspark.	0.3	NO191434
BLAI/33	17/33	Ardblair Path: Coupar Angus Road (A923) to Welton Road via Blairgowrie House Road.	0.4	NO182446
BLAI/53		The Green Road: A923 Coupar Angus Road to Woodlands Road, Rosemount.	0.4	NO186434
BLAI/57		A926 Alyth Road to Kirkton Road at Rattray Burn, Old Rattray.	0.2	NO190456
BLAI/58	18/3	Middleton Muir Walk: Middleton to Blackcraig Forest.	2.6	NO139488
BLAI/68	17/24	Stormont Loch Walk: A923 Coupar Angus Road at Bendochy to Stormont Loch.	0.4	NO195422

Blairgowrie & Rattray Community Council (continued)

Number of Core Paths: 60 Length of Core Paths: 65 km

CP Code	RoW Code	Description of Path	Length (km)	Grid Ref
BLAI/100		River Ericht Path: A93 footway at Boat Brae, Blairgowrie Bridge to Ashgrove Road.	0.2	NO181452
BLAI/102		River Ericht path (north bank): West Mill to Kitty Swanson's Bridge.	3.3	NO213446
BLAI/103		River Ericht path (south bank): Kitty Swanson's Bridge to Rosemount.	3.1	NO210440
BLAI/104		River Ericht path: linking path off Welton Road at Skirnie Park.	0.2	NO184446
BLAI/105		Riverside path, Blairgowrie Bridge to Cuttle Burn.	0.5	NO179454
BLAI/106		The Old Mill to A93 via Keathbank Bridge.	0.2	NO177462
BLAI/110		Lornty Bridge to Middle Mause.	1.1	NO169468
BLAI/117		The Knockie Path: Footways, Burnhead Road and Newton Street down to Newton Terrace.	0.8	NO173454
BLAI/119		Brucefield Road to The Welton.	0.8	NO192439
BLAI/121		Golf Course Road (from A93 to A923).	1.8	NO181432
BLAI/122		Field path & disused railway, Stormont Crossing Cottage to A923 at Station House.	0.7	NO192429
BLAI/123		Link path, Lochside to Golf Course Path in Meikleour Wood.	0.4	NO186418
BLAI/125		A923 footway, Golf Course Road to Bendochy.	1.2	NO194427
BLAI/126		A93 at Burnbank to Whiteloch Avenue at Inverblair.	1.4	NO170421

CP Code	RoW Code	Description of Path	Length (km)	Grid Ref
BLAI/127		Bluebell Wood Path: Whiteloch to Bluebell Wood.	0.6	NO167431
BLAI/129		Cateran Trail: Knocky Wood to West Gormack via East Gormack.	2.5	NO153463
BLAI/130		A928 East of Kinloch to Knockie Path, via South Gormack.	1.8	NO155452
BLAI/131		A923 east of Ardblair Castle to Cateran Trail, via Hillbarns.	1.7	NO162452
BLAI/132		Ardblair Path: A923 Dunkeld Road footway from Shaw Street to east of Ardblair Castle.	1.0	NO169447
BLAI/135		A923 east of Ardblair Castle to B947 at Northallerton Cottage.	0.8	NO162442
BLAI/136		Ardblair Path: A923 via Myreside to Moss of Ardblair.	0.4	NO167445
BLAI/138		Bluebell Wood Path: The Whins to Bluebell Wood via Muirton of Ardblair.	0.8	NO168436
BLAI/139		Bluebell Wood (Darroch Wood) circuit from B947 at Northallerton Cottage.	1.2	NO164436
BLAI/143		Ardblair Path: A923 Coupar Angus Road to Poplar Avenue via Holly Crescent & Paterson Drive.	0.3	NO181443
BLAI/144		Ardblair Path: A923 footway, Blairgowrie House Road to path to Holly Crescent.	0.2	NO182444
BLAI/145		Bluebell Wood & Ardblair Paths: A93 footway from Blair Muir path (north of Cemetery) to Burnbank caravan site.	2.2	NO173429

Blairgowrie & Rattray Community Council (continued)

Number of Core Paths: 60 Length of Core Paths: 65 km

CP Code	RoW Code	Description of Path	Length (km)	Grid Ref
BLAI/146		Golf Course Road to A93 Perth Road at Dalmore Hotel.	0.4	NO174432
BLAI/151		Drimmie Wood Path: Forehill to Glendams.	1.2	NO206484
BLAI/152		Drimmie Wood Path: Drimmie Road to West Tullyfergus.	2.4	NO203488
BLAI/157		Woodlands Road at Woodlands Cottage to Elm Drive.	0.3	NO181441
BLAI/158		Poplar Avenue to Elm Drive.	0.2	NO180442
BLAI/161		A926 at Easter Rattray to St Fink road via Clayhills.	2.1	NO206465
BLAI/162		A93 footway Dunroamin to Craighall Bridge.	0.4	NO175470
BLAI/170		Footway, Whiteloch Avenue, from A93 to Inverblair Farm.	0.3	NO171425
BLAI/171		Cattymill Burn loop, from Meadows Cottage to Meadows of Ballied.	1.6	NO118457

Braco & Greenloaning Community Council

Number of Core Paths: 13 Length of Core Paths: 24 km


CP Code	RoW Code	Description of Path	Length (km)	Grid Ref
BRAC/5	31/5	River Knaik path: A822 at Ardoch Bridge to B827 south of Mill of Ardoch.	1.3	NN836105
BRAC/104		Riverside path from A822 along Allan Water, westwards.	1.1	NN830076
BRAC/105		River Knaik path: A822 in Braco opposite Garage to Allan Water bridge.	1.9	NN836086
BRAC/106		A822 to B8033 via Keirallan.	0.7	NN834089
BRAC/108		B8033 at Wester Feddal to B8033 Muckle Burn via Bentick.	3.4	NN814080
BRAC/109		Footway beside B8033, from A822 to Keir Burn.	0.5	NN835096
BRAC/110		River Knaik path: A822 at Ardoch Bridge to BRAC/111 at old sawmill.	2.5	NN832105
BRAC/111		Path from Feddal Road at Braco Hall to Braes of Doune, Stirling.	8.1	NN800102
BRAC/113		Linking path at Nether Braco (BRAC/110 to BRAC/111).	0.2	NN835104
BRAC/114		A822 footway, Ardoch Bridge, Braco, to Allan Water bridge, Greenloaning.	2.1	NN836088
BRAC/116		A822 at Ardoch Bridge, Braco to minor road at Clatteringford.	1.4	NN842100
BRAC/118		Linking path from A822 lay-by to River Knaik path (BRAC/5).	0.1	NN838101
BRAC/126		Linking path from River Knaik path (BRAC/105) at Sewage Works.	0.3	NN837090

Bridgend, Gannochy & Kinnoull Community Council

Number of Core Paths: 22 Length of Core Paths: 16 km

CP Code	RoW Code	Description of Path	Length (km)	Grid Ref
KINL/1	5/1	Riverside Walk: West Bridge Street via Norrie Miller Park & Bellwood Riverside Park to railway bridge.	1.2	NO122233
KINL/2	5/2	Barnhill Path No 1: from Dundee Road via Barnhill & Fairmount Terrace to Castle Battery.	0.8	NO126225
KINL/3	5/3	Barnhill Path No 2: upper path from Balnacraig School to Castle Battery.	0.6	NO127224
KINL/4	5/4	Langley Drive to Mount Tabor Cottage.	0.3	NO131237
KINL/5	5/5	Langley Drive to Corsie Hill Road at Corsie Hill Cottages.	0.3	NO134236
KINL/18	39/18	Milkboy's Walk, Gannochy Walk to Coronation Road at Mayfield.	0.9	NO134249
KINL/19	39/19	Kinnoull Hill Bridleway: Corsiehill to west of Jubilee car park entrance.	0.4	NO138236
KINL/28	39/28	Murray Royal Path from Gannochy Road at Annat Road to Muirhall Road.	0.9	NO130240
KINL/50	39/2	Langlands' Road Path, A94 to Quarrymill Woodland Park.	0.7	NO125250
KINL/52	5/1	Riverside Walk: Lairwell via Willowgate Fishery to Bellwood Park.	1.0	NO124225
KINL/54	39/1	Annaty Burn Path, Scone Bridge to A93 at Quarrymill.	1.1	NO124253
KINL/100		Gannochy Road footway, from Muirhall Road to Gannochy Walk.	0.9	NO127243
KINL/103		Corsie Hill Cottages to Kinnoull Hill Stone Table.	1.1	NO136231

CP Code	RoW Code	Description of Path	Length (km)	Grid Ref
KINL/106		St Marys Cottage, Hatton Road, above St Mary's Monastery, on west flank of Kinnoull Hill.	0.7	NO133231
KINL/107		Barnhill up to west flank of Kinnoull Hill via Greenknowes.	1.0	NO130227
KINL/108		Link path (KINL/103 to KINL/106) above Kinnoullhill Quarry.	0.3	NO135233
KINL/112		Loop path from KINL/3 up to The Rounal and down again.	0.8	NO128224
KINL/125		Link path (KINL/103 to WCAR/124) above Corsiehill.	0.3	NO138233
KINL/127		A93 footway, West Bridge Street to Quarrymill entrance.	1.3	NO121245
KINL/135		Path up west flank of Kinnoull Hill to Stone Table.	0.6	NO134228
KINL/142		Path from Milkboy's Walk to Muirhall Farm Cottages.	0.6	NO135246
KINL/143		A94 footway, Langlands' Road Path to Langleybank.	0.6	NO129250



Burrelton & District Community Council

Number of Core Paths: 52 Length of Core Paths: 678 km

CP Code	RoW Code	Description of Path	Length (km)	Grid Ref
BURR/2	37/2	Path from Manse Road, Woodside, via football ground, to road opposite Brunty Farm.	0.6	NO199377
BURR/3	37/3	Gray Park via Kinnochtry Holdings to West Kinnochtry House.	1.8	NO206363
BURR/4	37/4	Path from Scott Street, Burrelton to BURR/2 via Village Acres.	0.4	NO198374
BURR/7	37/7	B953 via Armadale Gardens to A94 at Balbeggie Village Hall.	0.4	NO170295
BURR/9	37/9	Campmuir road east of Sewage Works via Woodside to Kinnochtry road at Boreland.	1.6	NO212372
BURR/11	37/11	Green Road, from Station Road to Station Road North.	0.3	NO202377
BURR/12	37/12	Guildtown Millennium Walk - west: from A93 via Cambusburn Road to A93 at Glenelg and Ochil Cottage.	0.5	NO132317
BURR/13	37/13A	Old Perth to Forfar Turnpike Road, from St Martins war memorial, via Kingswell to the start of Dunsinnan Wood.	3.3	NO163315
BURR/14	37/14	Whitefield Road, Wolfhill, via Little Whitefield to A94 north of Croftanrigh.	2.8	NO170331
BURR/15	37/15	Path from Saucher road, Kinrossie to A93 north of Croftanrigh.	1.0	NO187328
BURR/16	37/16	Green Road: Thorngreen north east to Kirkton of Collace road.	0.4	NO191321
BURR/17	37/17	Old Coach Road, Kirkton of Collace to road junction just north of Bowbridge.	1.2	NO194314

CP Code	RoW Code	Description of Path	Length (km)	Grid Ref
BURR/18	37/18	School Road: Kirkton of Collace, via Bandirran Hill to B953 west of Bandirran.	1.4	NO200313
BURR/19	37/19	Bogs Road: Collace at Keepers Cottage to Kirkton of Collace road.	0.7	NO202323
BURR/20	37/20	Collace to Dunsinane Hill.	0.8	NO210318
BURR/50	37/13B	Old Perth to Forfar Turnpike Road, from BURR/14 in Dunsinnan Wood to minor road at Redstone.	1.3	NO182337
BURR/51	39/10B	Bauchland, St Martins to Muirward Road and A94.	1.5	NO152292
BURR/89	37/89	Dunsinnan Road, Wolfhill to Lady Macbeth Walk.	0.4	NO156334
BURR/101		A94 footway, Woodside crossroads to Coupar Burn bridge.	0.4	NO206380
BURR/102		A93 at Mavisbank to St Martins road via Williamston.	1.2	NO137309
BURR/104		A93 at School Road, Guildtown, north to Wolfhill Road.	0.4	NO133321
BURR/105		Guildtown Millennium Walk - east: from Oakbank Road via Northfield Road to Hall Road.	0.5	NO134318
BURR/106		Guildtown Millennium Walk - southwest: from Cambusburn Road to Loanfolds access track.	0.5	NO132314
BURR/107		A93 via Newmiln to Loanfolds access track.	1.5	NO129306

Burrelton & District Community Council (continued)

Number of Core Paths: 52 Length of Core Paths: 67 km

CP Code	RoW Code	Description of Path	Length (km)	Grid Ref
BURR/109		Path to Stone Circle from Cambusmichael road.	0.3	NO109312
BURR/111		Cambusmichael Burn path: A93 south of Guildtown to minor road east of Cambusmichael	1.6	NO125318
BURR/113		Stormontfield to Riverside Path southwest of Fishponds.	0.9	NO103305
BURR/114		A94 footway, Morningside through Balbeggie to Pitskelly access track.	2.0	NO166290
BURR/115		Riverside path, Cambusmichael to Colenhaugh.	4.6	NO110311
BURR/132		B953 by Balhill to Montague.	1.0	NO184297
BURR/133		Southtown of Bandirran to Balhill &	2.3	NO196297
BURR/134		B953 via Southtown of Bandirran to Kinnaird via Franklyden.	0.9	NO204303
BURR/135		Hawthorn Bank to Old Church Road via Struie Bank, Wolfhill.	0.3	NO154334
BURR/138		Guildtown Millennium Walk - east: Hall Road, Guildtown to St Martins road.	0.5	NO136315
BURR/151		Newbigging via Pathside of Newbigging to Guildtown-Burrelton	1.3	NO156347
BURR/154		A94 at Pitskelly to St Martins at Kirkstyle.	2.4	NO162302
BURR/158		Craigmakerran to St Martins road via Blackfaulds.	1.3	NO141319

CP Code	RoW Code	Description of Path	Length (km)	Grid Ref
BURR/159		Old Church Road, Wolfhill to Wolfhill Road, Guildtown, via Redford & Craigmakerran.	2.3	NO142329
BURR/160		Wolfhill at Caroline Place to Old Perth to Forfar Turnpike Road south of Kingswell.	2.0	NO159325
BURR/162		Old Perth to Forfar Turnpike Road via Cairnbeddie to St Martins road	1.3	NO151309
BURR/163		A93 footway in Guildtown, Cambusburn Road to Glenelg.	0.3	NO133317
BURR/169		A94 at Redfield to St Martins road via Gairdrum Cottages.	1.7	NO162290
BURR/171		B953 footway from A94 to Armadale Gardens.	0.3	NO170293
BURR/176		Over Buttergask Cottages to B953 via Round Law.	2.4	NO226339
BURR/179		Path from Redstone-Saucher road to BURR/15.	1.0	NO190333
BURR/180		Path from Redstone-Saucher road to minor road at Damside Cottage.	0.6	NO197336
BURR/190		Link roads, from A94 opposite Whitelea Road, via Gray Park, to Viewfield Place.	0.2	NO200368
BURR/191		Path junction north of Wellsies Cottage via Strelitz Wood link to Whitelea Road opposite Milestone Farm.	2.1	NO182367
BURR/193		Path junction north of Wellsies Cottage via Wellsies & School Road to A94 at Burrelton.	1.8	NO193371

Burrelton & District Community Council (continued)


Number of Core Paths: 52 Length of Core Paths: 67 km

CP Code	RoW Code	Description of Path	Length (km)	Grid Ref
BURR/197		Field edge path linking A94 north of Woodside crossroads to BURR/198 at Station Road.	0.4	NO203378
BURR/198		Woodside at Station Road via disused railway to path junction north of Wellsies Cottage.	2.1	NO194376
BURR/199		Riverside path, Cargill to Campsie	4.9	NO137352

Central Community Council

Number of Core Paths: 7

CP Code	RoW Code	Description of Path	Length (km)	Grid Ref
CENT/1	1/1	Path from Tay Street via Railway Bridge to Dundee Road.	0.6	NO122230
CENT/3	1/3	Manson Terrace to Friarton Road at Friarton Buildings.	0.4	NO117220
CENT/52	2/1	Towns Lade Cycleway: West Mill Street to Caledonian Road.	0.2	NO114237
CENT/100		Tay Street footway, Royal George Hotel to Marshall Place.	0.7	NO120234
CENT/101		Path across the South Inch (northeast to southwest by Craigie Burn).	0.6	NO116228
CENT/103		A912 footway/cyclepath from Gleneagles Road to Craigend Interchange (west side of main road).	1.2	NO118209
CENT/104		South Inch paths, railway underpass via Scott Monument to centre of the Inch by boating lake.	0.7	NO115229



City South Community Council

Number of Core Paths: 21

Length of Core Paths: 11 km

CP Code	RoW Code	Description of Path	Length (km)	Grid Ref
CTYS/1	3/1	Buckie Braes path, Low Road to Glendevon Road.	1.6	NO104222
CTYS/2	6/2	Tinkers Loan: Ettrick Drive to Cedar Drive at Lamberkine Drive.	0.4	NO085233
CTYS/3	3/3	Low Road, Cherrybank to Craigie Knowes Road.	1.0	NO104223
CTYS/4	3/4	Verena Terrace to Craigie Knowes Road opposite Craigie Knowes Avenue.	0.1	NO109222
CTYS/13	34/13	Old Gallows Road: West Mains Avenue to Fittis Road.	0.4	NO086237
CTYS/20	42/20	Glendevon Road to A9 bridge at St Magdalene's Hill.	0.6	NO108215
CTYS/100		Path east of Buckie Braes, linking top & bottom to CTYS/1.	0.3	NO100222
CTYS/101		Craigie Knowes Community Woodland west path (Craigie View to CTYS/1).	0.6	NO106220
CTYS/102		Orchard Place to CTYS/3.	0.3	NO104226
CTYS/103		Craigie Knowes Community Woodland east path (Craigie Knowes Road to CTYS/1).	0.4	NO108219
CTYS/104		Path from Glenearn Road on north side of Craigie Burn to South Inch.	0.2	NO113226
CTYS/105		Gleneagles Road to A9 bridge at St Magdalene's Hill.	1.1	NO110213
CTYS/106		Footway, Craigie Knowes Road (CTYS/3 to CTYS/103).	0.0	NO108221

CP Code	RoW Code	Description of Path	Length (km)	Grid Ref
CTYS/107		Link to Round Perth route from Lauder- Abbotsford Crescents path.	0.1	NO082234
CTYS/111		Fairies Road via Viewlands Park to Hamilton Place.	0.6	NO099235
CTYS/112		Cycleway, Lamberkine Drive & Cedar Drive to Fairhill View & Glasgow Road at Woodlands.	1.4	NO089228
CTYS/113		Glasgow Road footway, Woodlands to Necessity Brae.	0.5	NO097226
CTYS/117		Round Perth route: Torwoodlee to Lamberkine Drive & St Boswells Place.	0.8	NO082233
CTYS/118		Torwoodlee to Fittis Road.	0.1	NO083235
CTYS/119		Link to Round Perth route from Ettrick Drive at Abbotsford Crescent.	0.1	NO082233
CTYS/120		Broxden to B9112 at Gallowspark Wood.	0.2	NO087225



Cleish & Blairadam Community Council

Number of Core Paths: 23 Length of Core Paths: 29 km

CP Code	RoW Code	Description of Path	Length (km)	Grid Ref
CLSH/1	48/1	Path from road through Cleish, passing to the east of the Manse, to bridge over Gairney Water.	0.3	NT095982
CLSH/4	48/4	The Haughs, Keltybridge to B996 at Blairadam Bridge.	0.6	NT141954
CLSH/5	48/5	Maryburgh to B996 south of Kinnaird Farm.	0.4	NT135962
CLSH/8	48/8	Ballingry road at Parenwell Cottage to B996 at Blairforge.	0.7	NT139965
CLSH/102		Forest track on northern flanks of Dumglow, from Kirkhill Common westwards to CLSH/104.	2.4	NT082970
CLSH/103		Blackhill Wood path, from west of Cleish House to CLSH/102.	2.0	NT084975
CLSH/104		Dumglow: Loch Glow Reservoir dam (in Fife) to minor road at Shank Burn.	4.3	NT081966
CLSH/106		Link path east of Dumglow (CLSH/102 to CLSH/104).	0.7	NT082966
CLSH/107		B996 at Blairfordel Lodge to Maryburgh.	0.5	NT139958
CLSH/117		Path west of Cleish Church via cemetery access track, to CLSH/1.	0.2	NT094981
CLSH/119		B996 at Lochran, over motorway to Windyknowe & Bambricks Wood, Blairadam Forest.	2.2	NT127965
CLSH/121		Blairadam Forest: loop path in Cowden Wood via Millstone Quarry.	1.1	NT109961
CLSH/122		Blairadam Forest: minor road at Dowie's Walls to Bambricks Wood.	2.7	NT112959

CP Code	RoW Code	Description of Path	Length (km)	Grid Ref
CLSH/123		Maryburgh (north) to Blairadam Forest at Bambricks Wood via North Blair.	1.1	NT131960
CLSH/124		Blairadam Forest: Bambricks Wood via Blairhill Wood to Horse Shoe Wood.	1.9	NT120958
CLSH/125		Blairadam Forest: Pieries Burn Bridge to Cowden Wood via Horse Shoe Wood.	1.3	NT115955
CLSH/126		Blairadam Forest: Loutenstane Wood loop.	1.0	NT115954
CLSH/127		Blairadam Forest: Kiery Craigs to Arlick Wood via The Rirum.	1.6	NT122952
CLSH/128		Blairadam Forest: The Rirum to Pieries Burn Bridge via Glen Wood.	1.0	NT120951
CLSH/130		Kelty Burn path, Keltybridge to Woodend, Fife.	0.4	NT137953
CLSH/142		Benarty Road, B996 at Blairfordel to Loch Ore, Fife.	0.8	NT146958
CLSH/144		B996 at Gairneybridge to B9097 via Fruix Farm.	0.8	NT127982
CLSH/147		Blairadam Forest: Keiry Craigs up Kelty Burn linking with Fife paths.	0.5	NT125950

Comrie & District Community Council

Number of Core Paths: 46

Length of Core Paths: 99 km

CP Code	RoW Code	Description of Path	Length (km)	Grid Ref
CMRI/1	25/1	Ruchill Path: Camp Road to Glen Artney Road at Cultybraggan.	2.8	NN770205
CMRI/2	25/2	Ruchill Path: B827 north of West Cowden to Cowden House gateway.	0.4	NN776207
CMRI/3	25/3	B827 north of West Cowden to Water of Ruchill via Ruchilside.	0.7	NN771207
CMRI/6	25/6	Bogton Braes path: Cowden House gateway south to B827 at Glascorrie road junction.	1.3	NN779202
CMRI/7	25/7	Maam Road & Glen Lednock Circular Path: from Monument Road via Deil's Cauldron to Monument Road below Melville's Monument.	1.6	NN768228
CMRI/8	25/8	Glen Lednock Circular Path: path from CMRI/9 in Laggan Wood to CMRI/36 at Shaky Bridge.	1.8	NN768236
CMRI/9	25/9	Laggan Wood Path: A85 at The Milton to Laggan Wood, north of Golf Course.	1.2	NN777227
CMRI/11	25/11	Earthquake Path & Sawdust Path: Dalchonzie Road to minor road north of Craggish Farm.	0.5	NN761216
CMRI/12	25/12	Bogton Braes & Ruchill Paths: Cowden Road. Upper Square via Cowden House gateway to Muirend.	0.9	NN779210
CMRI/13	25/13	Glen Artney Path, from Cuilt Farm access track via Dalrannoch & Dalchruin to Glen Artney road.	7.1	NN739184
CMRI/14	25/14	Ruchill Path: Dalginross via Field of Refuge to Camp Road.	0.5	NN773216

CP Code	RoW Code	Description of Path	Length (km)	Grid Ref
CMRI/15	25/15	Invergeldie up Invergeldie Burn to Dunan in Glen Almond.	8.0	NN747306
CMRI/16	25/16	Invergeldie to north end of Loch Lednock.	7.0	NN720288
CMRI/17	25/17	Bogton Braes Path: from minor road at Mill of Fortune, round west side of Cowden Loch to minor road at Drummondernoch.	2.5	NN790204
CMRI/18	25/18	Maam Road: A85 at Kindrochet, passing north of Dunira, to Glen Lednock road north west of Monument.	5.6	NN743238
CMRI/19	25/19	Maam Road: Glen Lednock road at Pollyrigg Wood to Cluan Wood.	1.9	NN757231
CMRI/20	25/20	Dundas Street via Melville Lane & Back O Toon Lane to Nurses Lane.	0.3	NN773221
CMRI/22	25/22	Earthquake Path: minor road at Craggish to Dalchonzie road.	2.0	NN756211
CMRI/23	25/23	Link path from A85 west of Twenty Shilling Wood to CMRI/19.	0.5	NN755225
CMRI/25	25/25	Ross Road to The Ross, south of Earthquake House.	0.3	NN764217
CMRI/35	25/35	Bogton Braes Path: Strowan Road east of fire station eastwards along riverbank to South Crieff Road west of Lennoch.	2.9	NN788216
CMRI/36	25/36	Glen Lednock Circular Path: The Milton to Glen Lednock via Balmuick and Shaky Bridge.	3.3	NN771236

Comrie & District Community Council (continued)

Number of Core Paths: 46 Length of Core Paths: 99 km

CP Code	RoW Code	Description of Path	Length (km)	Grid Ref
CMRI/43	25/43	Laggan Wood & Glen Lednock Circular Paths: Laggan car park and A85 to Dundas Street car park via School Road.	0.7	NN774221
CMRI/50	24/6A	Trowan Cottage to Sir David Baird's Monument.	0.7	NN823216
CMRI/51	25/20	Nurses Lane: Drummond Street to CMRI/43.	0.1	NN774222
CMRI/53	25/7	Lord Melville's Monument: Path from Monument Road opposite CMRI/7 to CMRI/18 via Monument.	0.9	NN765236
CMRI/54	25/19	Glen Boltachan: Maam Road east of Whitehouse of Dunira to Loch Boltachan.	6.1	NN723250
CMRI/57	25/13	Glen Artney Path, from Glen Artney car park, passing south of Auchinner, to Callander, Stirling.	5.2	NN689150
CMRI/101		Torlum Path: Newburgh Cottage to Glentarf.	1.9	NN802202
CMRI/104		Torlum Path: B827 at Auchingarrich via Barr Dubh to Strowan-Balloch Road.	6.4	NN803195
CMRI/107		Ruchill Path: Path from junction of South Crieff Road & Strowan Road south to path to Muirend.	0.3	NN779211
CMRI/110		Laggan Wood & Glen Lednock Circular Path: Laggan car park north along banks of River Lednock to Laggan Wood.	1.1	NN773226
CMRI/111		Glen Lednock Circular Path: Monument Road from Dundas Street northwest to junction with CMRI/7.	0.1	NN770221
CMRI/117		Deil's Cauldron walkways & staircase.	0.1	NN767235

CP Code	RoW Code	Description of Path	Length (km)	Grid Ref
CMRI/122		Turret Dam to Burial Ground via path west of Braefordie.	9.1	NN798247
CMRI/123		A85 at Comrie Croft to link with CMRI/122 south of Charles' Wood and Mount Pleasant	1.6	NN797231
CMRI/126		A85 at Tomperran via disused railway to minor road at Thornhill Lodge.	4.7	NN799219
CMRI/127		Disused railway, minor road north of Dalchonzie to Tynreoch.	2.0	NN730230
CMRI/128		Link from A85 at Kindrochet to disused railway.	0.4	NN724232
CMRI/133		Earthquake Path & Glen Lednock Circular Path: A85 footway, from Bridge Street to Bridge of Ross.	0.7	NN770220
CMRI/137		Laggan Wood Path: A85 footway, from Laggan car park to Lodge at West Lodge Caravan Park.	0.8	NN781224
CMRI/140		A85 at West Lodge Caravan Park, over Craig More shoulder, to CMRI/122.	1.2	NN787228
CMRI/143		Link from Melville Lane to School Road.	0.0	NN773221
CMRI/144		Wee Cauldron Loop.	0.1	NN768229
CMRI/145		Comrie Millennium Footpath link to CMRI/9 west of Burial Ground.	0.3	NN777228
CMRI/147		Bogton Braes Path: from Dunira Street over Dalginross Bridge to South Crieff Road at Strowan Road.	1.2	NN776215

Coupar Angus & Bendochy Community Council

Number of Core Paths: 25 Length of Core Paths: 28 km

CP Code	RoW Code	Description of Path	Length (km)	Grid Ref
COUP/4	21/4	Thorn Alley, A923 at Cothall to Candlehouse Lane.	0.5	NO224398
COUP/7	21/7	Greenburn Path, Coupar & Kettins Burns.	0.8	NO228400
COUP/14	21/14	Monk Myre path, East Myreriggs to Ardmuir.	0.8	NO208428
COUP/17	21/17	Fishermans Path, Coupar Angus Common to By-Ways.	0.4	NO225407
COUP/30	17/30	Kitty Swanson's Bridge to Coupar Grange.	0.6	NO224435
COUP/50	21/17	Fishermans Path, By-Ways to River Isla riverside path.	0.5	NO224410
COUP/101		By-Ways to River Isla riverside path.	0.9	NO221410
COUP/102		River Isla riverside path, A923 at Buttery Bank to Balbrogie.	4.4	NO227415
COUP/103		River Ericht path (south bank): Kitty Swanson's Bridge to Parkhead Farm.	0.9	NO223440
COUP/104		Blairgowrie Road opposite Beech Hill Road to Fishermans Path.	0.6	NO222406
COUP/106		A923 at Sewage Works to path junction east of Kemphill.	0.7	NO211401
COUP/107		Caddam Road at disused railway via near Kemphill to road bend at Main Plantation.	1.4	NO209396
COUP/113		A94 at Stobcross to River Isla riverside path at Balbrogie.	1.0	NO242423
COUP/114		A94 at Stobcross to Woodside.	1.4	NO251421

CP Code	RoW Code	Description of Path	Length (km)	Grid Ref
COUP/118		River Isla riverside path, Balbrogie to Boat of Bardmony road.	2.0	NO241435
COUP/121		A923 footway, Moray Place to Markethill.	0.7	NO224396
COUP/124		A94 footway, Princelands Road to Arthurstone.	3.9	NO240417
COUP/125		A923 footway, Myreriggs road to Bendochy.	0.3	NO198421
COUP/128		Buttery Bank link path.	0.1	NO215403
COUP/131		East Myreriggs to minor road opposite Mudhall access track.	1.1	NO217426
COUP/133		Easter Bendochy to minor road south of East Myreriggs.	1.4	NO215422
COUP/134		Link at Meadowside Farm to path along disused railway to Candlehouse Lane.	0.1	NO229404
COUP/137		Blairgowrie Road footway at Buttery Bank.	0.5	NO217403
COUP/139		A94 footway, Burnside to Coupar Burn bridge.	1.9	NO213389
COUP/140		Candlehouse Lane east along disused railway to minor road.	1.3	NO229403

Crieff Community Council

Number of Core Paths: 21 Length of Core Paths: 13 km

CP Code	RoW Code	Description of Path	Length (km)	Grid Ref
CRIF/1	23/1	Maxton Road to Kincardine Road near Alligan Road.	0.2	NN868212
CRIF/3	23/3	River Earn Path: Carrington Terrace to Sauchie Road, Crieff.	0.1	NN859216
CRIF/4	24/4	Kincardine Walk (north of Wester Crieffvechter and Pittentian).	0.7	NN872210
CRIF/7	23/7	River Earn Path: Ford Road at Crieff Cemetery to Sauchie Road.	0.8	NN858214
CRIF/9	23/9	The Knock Path, The Spoke Road: Callum's Hill to Highlandman Loan.	0.4	NN875224
CRIF/13	23/13	Ferntower Road to Perth Road via Crieff Golf Course.	0.4	NN870223
CRIF/16	23/16	Westerleigh to Culcrieff Wood.	0.8	NN863226
CRIF/51	24/5	Currochs & Laggan Hill Paths: access path to Lady Mary's Walk, Crieff from Bridge of Turret.	0.8	NN854219
CRIF/52	24/6	Laggan Hill & Trowan Paths & Lady Mary's Walk: Turretbank Road by Laggan Road to Turret Lodge.	0.4	NN854220
CRIF/54	30/11A	River Earn Path: South Bridge End via Alichmore Lane to path junction north of Crosshead of Alichmore.	0.5	NN855206
CRIF/56	24/7	Laggan Hill & Currochs Paths: Turret Lodge to Laggan Quarry.	0.8	NN850222
CRIF/100		The Knock & Hosh Paths: Knock access road.	0.8	NN866225
CRIF/101		The Knock Path: Knock Summit path.	1.0	NN866229

CP Code	RoW Code	Description of Path	Length (km)	Grid Ref
CRIF/103		The Knock Path: A85 footway, Callum's Hill to Mid Lodge.	0.7	NN875225
CRIF/105		The Knock Path: link path, Ancaster/ Knock Roads to the Knock.	0.2	NN864224
CRIF/109		Track north of the Knock via upper car park.	0.9	NN866230
CRIF/110		Gilmerton to north of Crieff Hydro via Ferntower.	0.5	NN867226
CRIF/113		Dallerie Road to Bridge of Turret, beside Turret Burn.	1.0	NN857218
CRIF/114		Kincardine Road footway from Pittenzie Road to Maxton Road.	0.2	NN868212
CRIF/115		Currochs & Laggan Hill Paths: Turretbank Road footway from Bridge of Turret to Dalvreck Bridge.	0.7	NN856224
CRIF/124		Currochs Path: Turretbank Road to Laggan Quarry.	1.2	NN851226



Dull & Weem Community Council

Number of Core Paths: 25 Length of Core Paths: 52 km

CP Code	RoW Code	Description of Path	Length (km)	Grid Ref
DULL/2	13/2	Camserney Village Access Road from B846.	0.8	NN818493
DULL/3	13/3	Old Camserney Road, Weem (loop path off B846).	0.6	NN845498
DULL/5	13/5	B846 at Drumdewan to Dull and Camserney.	1.7	NN811491
DULL/6	13/6	Riverside path, B846 at Tay Bridge, Aberfeldy to Strathtay Road.	0.6	NN851495
DULL/100		Footway and off road path beside B846, Weem Parish Church to Tay Bridge, Aberfeldy.	1.2	NN847495
DULL/105		Link path from Tay riverside path to B846 at House of Menzies.	0.5	NN832490
DULL/106		Path from Dull, south west to B846 at Appin House.	0.6	NN805489
DULL/143		Drummond Hill lower circuit (north).	1.7	NN778478
DULL/144		Link path beside Camserney Burn from Tay riverside path to B846.	0.7	NN820487
DULL/145		Tay riverside path, Tay Bridge, Aberfeldy to B846 at Comrie Bridge.	7.4	NN818485
DULL/146		Glengoulangie car park to B846 at White Bridge.	1.6	NN770534
DULL/147		B846 at White Bridge to Schiehallion path.	2.8	NN763546
DULL/148		Link path from Tay riverside path to B846 near Castle Menzies.	0.7	NN839491

CP Code	RoW Code	Description of Path	Length (km)	Grid Ref
DULL/150		Weem westwards to Castle Menzies grounds and B846.	0.6	NN840495
DULL/152		Weem Woods loop path, from near Weem pond.	1.5	NN842498
DULL/153		Weem at Manse to Glassie.	1.0	NN847502
DULL/154		Shenavail to Glassie via Rawer.	1.4	NN842504
DULL/156		Camserney Falls north of Weem Hill to Cnoc Rawer.	4.8	NN823511
DULL/157		Strathtay Road at Easter Cluny towards Farragon Hill (to Cluny Burn crossing only).	3.2	NN874523
DULL/158		Strathtay Road via Cuil to DULL/159 east of Glassie.	1.9	NN857504
DULL/159		Glassie link path (DULL/153 to DULL/158).	1.5	NN855508
DULL/160		Path from 600m east of Glassie NE then NW then SW to Cnoc Rawer.	4.5	NN849517
DULL/161		Link path, east of Camserney Burn, from DULL/169 to DULL/165, near Lurgan.	1.3	NN816502
DULL/165		Dull to Camserney Burn via Dull Wood.	5.5	NN800498
DULL/169	_	Camserney to Cnoc Rawer by Weem Hill via Shenavail.	4.0	NN825506

Dunkeld & Birnam Community Council

Number of Core Paths: 66 Length of Core Paths: 164 km

CP Code	RoW Code	Description of Path	Length (km)	Grid Ref
DUNK/1	15/1	Glen Almond path: A822 at Newton Bridge west via Conichan, Auchnafree, Dalriech to Dunan. Rob Roy Way.	15.7	NN815327
DUNK/3	32/3A	Loch of the Lowes Path: Loch of Lowes to Dunkeld above Brae Street.	1.5	NO038428
DUNK/6	18/6A	Loch Ordie, Atholl Woods & Loch of the Lowes Paths: Dunkeld to Kirkmichael, A923 at Cally Lodge to north of Loch Ordie.	12.1	NO023478
DUNK/7	35/7	(Part) Braan & Inchewan Paths, Glen Garr Path: A822 at Rumbling Bridge to Upper Obney.	2.2	NO006404
DUNK/10	32/10	Birnam Riverside Path: River Braan at Bowling Green to Perth Road at Sewage Works via Birnam Oak.	3.4	NO032415
DUNK/11	32/11	Birnam Hill Path & Inchewan Path: Perth Road at Birnam Glen to Birnam Hill and King's Seat.	2.1	NO030410
DUNK/14	32/14	Birnam Hill Path: Birnam Quarry car park to Stair Bridge viewpoint and King's Seat.	2.9	NO036398
DUNK/15	32/15	Braan Path: Hermitage car park on route of Old Military Road to Rumbling Bridge.	2.1	NO005418
DUNK/22	32/22	Braan Path: Inver car park via Hermitage Bridge to Craigvinean Cottage.	2.1	NO008417
DUNK/23	32/23	Fiddlers & Inver Paths: path beside River Tay, from River Braan at Bowling Green to Newton Craig car park.	3.6	NO013429

CP Code	RoW Code	Description of Path	Length (km)	Grid Ref
DUNK/24	32/24	Inchewan Path: path beside Inchewan Burn from Birnam Glen to Glen Garr path, via Balhomish.	3.1	NO017408
DUNK/25	32/25	Bishops & Fiddlers Paths: A923 at car park via Bishop's Hill to Hilton Hotel driveway.	1.3	NO021426
DUNK/26	32/26	Atholl Woods Path: Kings Pass, west of Craig a Barns, south of Rotmell Wood, to Mill Dam.	5.3	NO018448
DUNK/52	32/3B	A923 on Golf Course access road via South Fungarth to Loch of Lowes & Dunkeld.	1.2	NO035430
DUNK/53	32/3C	Brae Street at Springwells to Golf Course car park.	1.0	NO030429
DUNK/54	32/3D	A923 at Etnie Brae to Golf Course car park via Fungarth.	0.6	NO034433
DUNK/55	32/10	Birnam Riverside Path: Birnam Hotel via Oak Road to Riverside path at Birnam Oak.	0.3	NO032419
DUNK/56	32/10	Birnam Hotel via St Mary's Road to Riverside Path behind St Mary's Towers.	0.4	NO033418
DUNK/57	32/10	Birnam Glen to Perth Road at Sewage Works via Craigbeithe, railway underpass & across the A9.	1.3	NO034413
DUNK/59	32/10	Fiddlers Path, Birnam Riverside Path: River Braan at Bowling Green to A923 at Little Dunkeld.	0.4	NO025421
DUNK/60	32/22	Braan Path: Inver car park to Ladywell Plantation, crossing A822.	0.7	NO016417

Dunkeld & Birnam Community Council (continued)

Number of Core Paths: 66 Length of Core Paths: 164 km

CP Code	RoW Code	Description of Path	Length (km)	Grid Ref
DUNK/61	32/22	Braan & Inchewan Paths: Tomgarrow to Ladywell Plantation.	2.0	NO010411
DUNK/62	32/22	Braan Path: A822 to Rumbling Bridge via car park.	0.4	NN997411
DUNK/63	32/23	Inver Path: Inver road footway east of Inver Bridge.	0.5	NO020420
DUNK/64	32/23	Braan Path & Inver Path: Inver Bridge via Hermitage car park and Ossian's Hall to Old Military Road above The Hermitage.	1.7	NO012420
DUNK/65	32/23	Inver Path: Old Military Road above The Hermitage to Newton Craig car park.	2.6	NO002427
DUNK/66	32/24	Inchewan Path: link path over Inchewan Burn near Ladywell Plantation.	0.2	NO020410
DUNK/67	32/24	Inchewan Path: Ladywell Plantation (east, south & west).	1.9	NO015413
DUNK/68	32/26	Atholl Woods Path: Cally Car Park to Polney Loch.	1.3	NO019433
DUNK/69	32/14	Birnam Hill Path: Birnam Quarry car park to railway underpass south of Craigbeithe.	0.7	NO039408
DUNK/70	32/25	Bishops Path: Hilton Hotel driveway from A923 to 250m east of hotel.	1.5	NO019426
DUNK/76	15/6	Glen Quaich path, from Quaich Bridge, Amulree to Kenmore hill road, via Turrerich. Rob Roy Way.	6.2	NN876379
DUNK/77	35/1	Little Glenshee to A822 in Strathbraan, via Aldmad Bridge.	3.9	NN953377

	(km)	Grid Ref
Fiddlers Path: A9 footway/cycleway over bridge at Newton Craig.	0.5	NO004438
Birnam Wood northern path, Rohallion Castle to Bee Cottage.	1.3	NO044397
Birnam Riverside Path: Perth Road footway, Birnam Hotel to Sewage Works.	1.1	NO035415
Loch Ordie Path: upper path, Mill Dam to Loch Ordie.	3.4	NO028485
Loch Ordie Lodge to Grewshill.	3.3	NO039493
Path from minor road east of Guay to Loch Ordie.	2.2	NO015495
Dowally to Raor Lodge.	1.7	NO008478
Path from minor road east of Guay to path junction by Dowally Burn.	1.9	NO008468
Link path east of Loch Kennard.	0.5	NN912460
Cally Loch to Rotmell Wood.	2.4	NO020451
Loch of the Lowes Path: forest track, Blairgowrie Road near Spoutwells to Cally Car Park.	0.9	NO026434
Link path at Birnam Bank.	0.1	NO029415
Rohallion path, from Rohallion Cottage via Robin's Dam to Birnam Wood.	0.5	NO041396
Griffin Forest southern loop track at Loch Kennard.	8.3	NN912463
Trochry at Ballinlick to Griffin Forest southern loop track.	9.4	NN954431
	Birnam Wood northern path, Rohallion Castle to Bee Cottage. Birnam Riverside Path: Perth Road footway, Birnam Hotel to Sewage Works. Loch Ordie Path: upper path, Mill Dam to Loch Ordie. Loch Ordie Lodge to Grewshill. Path from minor road east of Guay to Loch Ordie. Dowally to Raor Lodge. Path from minor road east of Guay to path junction by Dowally Burn. Link path east of Loch Kennard. Cally Loch to Rotmell Wood. Loch of the Lowes Path: forest track, Blairgowrie Road near Spoutwells to Cally Car Park. Link path at Birnam Bank. Rohallion path, from Rohallion Cottage via Robin's Dam to Birnam Wood. Griffin Forest southern loop track at Loch Kennard. Trochry at Ballinlick to Griffin Forest	bridge at Newton Craig. Birnam Wood northern path, Rohallion Castle to Bee Cottage. Birnam Riverside Path: Perth Road footway, Birnam Hotel to Sewage Works. Loch Ordie Path: upper path, Mill Dam to Loch Ordie. Loch Ordie Lodge to Grewshill. 3.3 Path from minor road east of Guay to Loch Ordie. Dowally to Raor Lodge. Dowally to Raor Lodge. 1.7 Path from minor road east of Guay to path junction by Dowally Burn. Link path east of Loch Kennard. Cally Loch to Rotmell Wood. 2.4 Loch of the Lowes Path: forest track, Blairgowrie Road near Spoutwells to Cally Car Park. Link path at Birnam Bank. 0.1 Rohallion path, from Rohallion Cottage via Robin's Dam to Birnam Wood. Griffin Forest southern loop track at Loch Kennard. Trochry at Ballinlick to Griffin Forest southern loop track.

Dunkeld & Birnam Community Council (continued)

Number of Core Paths: 66 Length of Core Paths: 164 km

		<u> </u>		
CP Code	RoW Code	Description of Path	Length (km)	Grid Ref
DUNK/121		Loch of Lowes at Letter via Loch of Butterstone to A923 at Butterglen.	2.7	NO059446
DUNK/122		Catchpenny to Loch of Butterstone.	1.6	NO065445
DUNK/123		Butterstone to Grewshill.	3.8	NO056471
DUNK/124		A923 at Loch of Craiglush to Mill Dam.	2.5	NO038454
DUNK/125		Loch Ordie Path: Mill Dam to Grewshill.	3.8	NO040473
DUNK/130		Craigvinean Forest track, Newton Craig to Dalguise.	8.7	NN991458
DUNK/131		Loch of the Lowes Path: SWT path at Loch of Lowes.	0.5	NO042434
DUNK/135		Link path, Loch Ordie (north west).	1.2	NO035501
DUNK/136		A923 via Spoutwell Road to Golf Course access road.	0.6	NO028430
DUNK/137		Inver Park to River Braan footbridge beside A9 bridge.	0.6	NO019421
DUNK/138		Path from minor road east of Guay, south to path junction by Dowally Burn.	1.9	NO007486
DUNK/140		Off road cycleway, Guay to Kindallachan.	0.8	NN996494
DUNK/141		Off road cycleway, Rotmell to Guay.	2.1	NO000481
DUNK/142		Off road cycleway, Dunkeld Station to B867 near Birnam Quarry.	1.4	NO035412
DUNK/144		Fiddlers & Loch of the Lowes Paths: A923 footway, Little Dunkeld over Dunkeld Bridge to Atholl Park.	0.8	NO026425
DUNK/145		Bishops & Fiddlers Paths: Bishop's Hill to north of A9 bridge over River Tay.	3.3	NO013433

CP Code	RoW Code	Description of Path	Length (km)	Grid Ref
DUNK/147		Loch of the Lowes Path: woodland path north of A923, from Golf Course road to forest track near Spoutwells.	0.4	NO028432
DUNK/155		A822 at Girron to Glen Almond at Kipney, via Creagan Soilleir.	3.9	NN914345



Dunning Community Council

Number of Core Paths: 29 Length of Core Paths: 37 km

CP Code	RoW Code	Description of Path	Length (km)	Grid Ref
DNNG/1	28/1	Dunning Burn path, Thorntree Square to Newton of Pitcairns at Sawmill Cottage.	0.7	NO021142
DNNG/9		Corb Glen: Coulshill to B934 at Corb Bridge.	2.2	NO006083
DNNG/10	28/10	Perth Road, Dunning to Lower Granco Street via Dunning Burn side.	0.2	NO019145
DNNG/11	28/11	Perth Road, Dunning at St Paul's Church to Lower Granco Street.	0.1	NO020146
DNNG/12	28/12	Kirk Wynd to Station Road at Bowling Green.	0.2	NO018146
DNNG/15	28/15	Newton of Pitcairns Road, via Dunning Park, to Bridge of Earn Road.	0.1	NO021143
DNNG/100		Pitcairns Glen loop path, from 200m above Sawmill Cottage.	2.8	NO027131
DNNG/103		Stewarts House to Pitcairns Glen loop path.	0.2	NO026135
DNNG/104		B934 between Marcassie Bridge and Pitmeadow, to Pitcairns Glen loop path.	0.5	NO024132
DNNG/105		Cat Walk: B934 south of Findony to B8062 at Millhaugh.	2.0	NO013138
DNNG/107		Duncrub Path: Auchterarder Road to Station Road.	1.7	NO012149
DNNG/108		Perth Road (B934) footway, Dunning.	0.5	NO020146
DNNG/109		Kirk Wynd to Kincladie Wood, via Dunning Burn.	1.0	NO020149
DNNG/110		Kincladie Wood circuit.	1.2	NO023153

CP Code	RoW Code	Description of Path	Length (km)	Grid Ref
DNNG/111		B934 north of Kincladie Wood to B9141 via Leadketty Holdings.	1.5	NO020154
DNNG/117		B934 to Baldinnies via Inverdunning House access track.	1.1	NO026163
DNNG/118		B9141 at Broom Villa via A9 underpass and banks of River Earn to old A9 at Dalreoch Bridge.	1.0	NO003174
DNNG/119		Old A9: AUCH/106 to the Broom of Dalreoch.	0.7	NN998171
DNNG/120		Forest track from B8062 at The Ship to Simpleside Hill.	4.1	NN991120
DNNG/125		B934 at Blaeberry Toll to Knowehead Forest circuit.	1.2	NO027100
DNNG/126		Knowehead Forest circuit (via Broadheadfold & Knowehead access tracks).	4.4	NO036101
DNNG/130		Clow Hill circuit to Water of May near Clow Bridge.	2.2	NO056112
DNNG/132		Clow Hill circuit.	3.5	NO060118
DNNG/136		Rollo Recreation Ground circuit.	1.4	NO016144
DNNG/137		Dun Knock paths, Newton of Pitcairns: accessed from opposite the School House, Crawfordene & Cottarknowe.	0.9	NO022141
DNNG/138		Perth Road footway (B934) from Romangate to Kincladie Wood.	0.2	NO022150
DNNG/139		Fisherman's path under railway bridge at Baldinnies.	0.6	NO024169

Dunning Community Council (continued)

Number of Core Paths: 29

CP Code	RoW Code	Description of Path	Length (km)	Grid Ref
DNNG/143		Path to Gray Stone from B934 at the Knowes.	0.5	NO023117
DNNG/144		Access track to Clow Hill circuit at Condie Hill.	0.7	NO064123

Length of Core Paths: 37 km

Earn Community Council

Number of Core Paths: 35

Length of Core Paths: 64 km

CP Code	RoW Code	Description of Path	Length (km)	Grid Ref
EARN/1	41/1	Wallace Road: Lochelbank to West Dron.	2.6	NO123149
EARN/4	42/4	Silver Walk: minor road north of Pitkeathly Wells Farm to minor road west of Kilgraston Cottages.	0.8	NO117173
EARN/5	42/5	Dunbarney Walk: A935 beside railway via Eastfield Farm & Dunbarney Quarry to B935 by Nether Pitcaithly.	2.5	NO119181
EARN/6	42/6	Clayton Park to Oudenarde via motorway underpass.	0.9	NO136180
EARN/8	42/8	Riverside Path: riverside to A912 at bridge.	0.3	NO131185
EARN/12	42/12	Ardargie to Glenearnhill by Castle Law, via Culteuchar.	2.6	NO089156
EARN/14	42/14	Kinnaird Road, Forgandenny to Kinnaird Lodge via Meikle Kinnaird.	1.7	NO085175
EARN/15	42/15	The Old Edinburgh Road: B935 at Kinnaird Place to Ardargie.	2.7	NO082169
EARN/20	42/20	Aberdalgie road west of Mailer to Moncrieffe via Callerfountain & Hilton Hill.	1.7	NO102207
EARN/21	42/21	Cuddies Strip Path: B9112 at Gallowspark Wood to Craigie Hill Golf Course.	1.0	NO096219
EARN/26	42/26	The Old Bakery, School Road to B935 at Kinnaird Place, Forgandenny.	0.2	NO087181
EARN/100		B935 at Baxterknowe to road to Forgandenny Cottages via Gallowmuir Wood.	1.7	NO095185

Earn Community Council (continued)

Number of Core Paths: 35

Length of Core Paths: 64 km

				<u> </u>
CP Code	RoW Code	Description of Path	Length (km)	Grid Ref
EARN/101		Rhynd to road to Easter Rhynd, via Balhepburn & Muirhead.	3.6	NO166198
EARN/103		Forest paths, B934 at Littlerig parking area to Middle Rigg by Stronachie.	2.4	NO056089
EARN/104		Moncrieffe Hill: low path to Moredun Top (above motorway cutting).	5.7	NO138195
EARN/106		Hilton Hill circuit, from EARN/20.	1.0	NO106210
EARN/108		B9112 at Gallowspark Wood to EARN/20 at Mailer Hill and Callarfountain.	2.6	NO098212
EARN/111		The Old Bakery, School Road to road to Forgandenny Cottages.	0.5	NO087184
EARN/112		Muckersie Mill south to loop path below White Craigs.	1.7	NO076152
EARN/117		Broxden to B9112 at Gallowspark Wood.	1.5	NO089221
EARN/118		Cairnie Cottage to top of B934, via A9 underpass.	1.3	NO028188
EARN/119		Stronachie to Mains of Struie.	2.7	NO076103
EARN/120		Gallowmuir Wood to Dunbarney Quarry via Old Windmill.	1.2	NO106184
EARN/121		B935 opposite Eastfield via South Dumbuils & Westhall to Glenearn.	2.9	NO100171
EARN/122		Path to Elcho Castle from EARN/101.	0.6	NO163207
EARN/125		Forteviot to May Cottage.	1.2	NO051169
EARN/126		B935 west of Forteviot via Milton of Forteviot and River Earn to B935 at Kildinny.	3.8	NO058181

CP Code	RoW Code	Description of Path	Length (km)	Grid Ref
EARN/129		Path of Condie to Water of May near Clow Bridge.	2.0	NO065112
EARN/130		Link path, north Garblie Wood, Ardargie Road to EARN/15.	0.9	NO078168
EARN/131		Hillside path, from EARN/121 between Glenearn and Westhall to Glenearnhill by Castle Law.	1.8	NO103157
EARN/135		Tarsappie Hill to Leitchill Quarry car park.	1.1	NO137206
EARN/139		A912 footway/cyclepath from Bridge of Earn to Craigend Interchange.	2.6	NO126195
EARN/141		Summerfield to West Dron.	1.1	NO124166
EARN/142		Moncrieffe Hill: High Path to Moredun Fort.	2.4	NO140197
EARN/144		Moncrieffe Hill: Tarsappie Hill loop.	1.4	NO131201



East Strathearn Community Council

Number of Core Paths: 31 Length of Core Paths: 67 km

CP Code	RoW Code	Description of Path	Length (km)	Grid Ref
ESTN/4	24/4	Kincardine Walk (north of Wester Crieffvechter and Pittentian).	0.8	NN879209
ESTN/6	24/6	Trowan Path & Lady Mary's Walk: Laggan Road to Trowan, via Laggan.	3.3	NN837217
ESTN/7	24/7	Laggan Hill Path: A85 opposite Tigh Beag to Crieff via Laggan Hill.	2.4	NN839226
ESTN/9	23/9	The Knock Path & The Spoke Road: Callum's Hill to Highlandman Loan at Cedarwood.	0.5	NN880225
ESTN/11	24/11	A85 at Drummy Cottages via Drumphin & Woodend to Madderty.	3.1	NN943226
ESTN/16	23/16	Hosh Path: Culcrieff Wood to Hosh Farm via Golf Club House.	1.3	NN859233
ESTN/50	23/17	Currochs & Hosh Paths: Dalvreck Bridge west of Turret Burn to Distillery & Hosh (Lovers Walk).	0.8	NN857231
ESTN/51	23/11	The Knock Path: Gilmerton to Knock of Crieff via Ferntower.	1.9	NN877231
ESTN/52	24/11	Fowlis Wester to A85 west of Drummy Cottages, via Drummy.	1.0	NN930236
ESTN/100		Currochs & Laggan Hill Paths & Lady Mary's Walk: Laggan Road to Puddock Wood.	2.9	NN844220
ESTN/102		Currochs Path: Dalvreck to Bridge of Hosh (west of Distillery).	1.0	NN855231
ESTN/105		Currochs & Hosh Paths: link path over Turret Burn at Glenturret Distillery.	0.3	NN856234

CP Code	RoW Code	Description of Path	Length (km)	Grid Ref
ESTN/107		Hosh Path: Culcrieff Wood to Turret Burn via Culcrieff Cottages.	0.7	NN859231
ESTN/108		Hosh Path: Knock access road to Golf Club House, east of Culcrieff Wood.	0.5	NN863229
ESTN/109		The Knock Path, north & east of summit ridge.	1.6	NN872233
ESTN/110		The Knock Path: A85 at Garden Lodge near Highlandman Loan, to Ferntower.	0.5	NN879231
ESTN/116		A85 opposite Tigh Beag to Trowan via Samson's Stone.	1.6	NN827220
ESTN/117		Ferneyfold to Balgowan Lime Store via Drumharvie.	0.8	NN970211
ESTN/119		Path from Strowan-Balloch Road to Knock Mary.	1.4	NN834197
ESTN/123		St David's road to New Fowlis- Kinkell Bridge road via Muirmouth.	1.9	NN933194
ESTN/128		Loch Turret access road and dam, from Hosh Farm.	5.6	NN836251
ESTN/129		Gorthy Wood path, west of Aldie to east of Sluidubh via Loch Horn.	2.5	NN960257
ESTN/131		Loch Turret to A822 at Parkneuk Burn near Falls of Monzie.	10.1	NN855267
ESTN/137		Knock of Crieff, north west (lower) path.	0.9	NN868232
ESTN/138		Knock of Crieff, summit path (east).	0.6	NN872233
ESTN/139		Loch Turret dam to Lochan Uaine.	5.9	NN803288
ESTN/142		Monzie old road, Monzie to A822	1.3	NN883254

East Strathearn Community Council (continued)

Number of Core Paths: 31 Length of Core Paths: 67 km

CP Code	RoW Code	Description of Path	Length (km)	Grid Ref
ESTN/144		The Knock Path: A85 footway, Gilmerton to Mid Lodge.	1.2	NN881231
ESTN/145		Balgowan to A85 near garage, via Newrow Lodge.	1.0	NN970239
ESTN/150		Turret Burn via Ton Eich & Creag Chaissean to ESTN/131 by Barvick Burn.	8.7	NN818280
ESTN/151		B8062 to St David's road via Shearerston.	1.2	NN923186

Errol Community Council

Number of Core Paths: 23

Length of Core Paths: 26 km

CP Code	RoW Code	Description of Path	Length (km)	Grid Ref
EROL/1	43/1	Auld Coos Road (Thieves Walk): North Bank Dykes to Elm Street.	0.4	NO251230
EROL/3	43/3	Gas Brae, Errol to Port Allen via Tay Lodge.	2.3	NO255219
EROL/4	43/4	Murie Cemetery access track to Loanfoot via Murie Gardens.	1.3	NO235224
EROL/7	43/7	Port Allen to Paddockmuir Wood.	4.2	NO232204
EROL/8	43/8	Seaside House access track to Tay riverbank foreshore northeast of Seaside House.	1.7	NO280250
EROL/12	43/12	High Street, via Norlands, to Elm Street	0.2	NO250228
EROL/100		Tay Lodge eastwards to Sewage Works road.	1.3	NO264226
EROL/104		Daleally to Sewage Works road at Tay coast.	2.0	NO262224
EROL/105		St Madoes Road to Daleally.	1.0	NO251222
EROL/106		Balcalk, Port Allen to Daleally Farm Cottages.	0.7	NO250216
EROL/111		New Farm Road.	1.0	NO260233
EROL/112		Station Road to New Farm.	0.5	NO258232
EROL/114		Footway, Errol Station to road junction at New Farm access track.	0.7	NO255240
EROL/115		Inchcoonans to Errol Station.	1.9	NO244240
EROL/116		Loan Brae footway, High Street, Errol to Beechgrove Place.	0.4	NO248228
EROL/118		Track through Paddockmuir Wood.	0.9	NO217199

Errol Community Council (continued)

Number of Core Paths: 23 Length of Core Paths: 26 km

CP Code	RoW Code	Description of Path	Length (km)	Grid Ref
EROL/119		Station Road to Loan Brae (path behind houses on Preston Watson Street).	0.7	NO254233
EROL/124		Footway, St Madoes Road, High Street to Murie Cemetery access track.	1.6	NO243223
EROL/125		Station Road footway, Gowrie Road to road junction at New Farm access track.	0.5	NO256234
EROL/126		Path from Station Road to Errol Station.	1.1	NO254238
EROL/128		Errol to Loan Brae west of Loan Farm Cottage.	0.8	NO248231
EROL/129		Drums of Ardgaith link to Glendoick.	0.7	NO221234
EROL/133		Elm Street footway, Auld Coos Road to Beechgrove Place.	0.3	NO249231

Fossoway Community Council

Number of Core Paths: 32

Length of Core Paths: 42 km

CP Code	RoW Code	Description of Path	Length (km)	Grid Ref
FSWY/1	50/1	Path from Crook of Devon (A977 west of Church Road) to road near Keith Hills, via Bull Stone & West Bank Wood.	1.7	NT034993
FSWY/7	50/7	Fossoway School to Ashbank via St Thomas' Cottage.	0.5	NO039005
FSWY/10		Rumbling Bridge Gorge Walk: Rumbling Bridge to Naemoor Road (including viewpoints & bridge).	0.7	NT017997
FSWY/11	50/11	Pitfar Lodge south to Tethyknowe via Lambhill Wood.	2.0	NT001962
FSWY/14	50/14	The Loan: path from Ashgrove, Crook of Devon, to minor road west of Carsehall (Loop Road).	0.3	NO038008
FSWY/15	50/15	Path from A977, Station Road via Broomhill Kennels & Drumbog to B9097 south of Drum.	1.6	NO042000
FSWY/16	50/16A	Naemoor Road at Rockcliffe, Crook of Devon to Yetts of Muckhart.	2.0	NO024006
FSWY/18	50/18A	A823 at Smithy House, Rumbling Bridge, via Blairhill & Muckhart Mill to Pathead Road, Clackmannanshire.	0.7	NT012996
FSWY/50		Link to A977 from FSWY/7 at The Poplars, Drum.	0.1	NO041005
FSWY/51	50/15	Bull Stone to Broomhill Kennels, Crook of Devon.	0.6	NT035997
FSWY/101		Gairney Water path, Drumbog to Easter Aldie.	1.7	NT055999



Fossoway Community Council (continued)

Number of Core Paths: 32 Length of Core Paths: 42 km

CP Code	RoW Code	Description of Path	Length (km)	Grid Ref
FSWY/103		Crook of Devon at Greenparks to Craiglaw via Harelaw.	1.7	NT029992
FSWY/104		A977 to Harelaw via Sewage Works track.	0.2	NT029997
FSWY/105		Rumbling Bridge Gorge walk, River Devon South Bank: Rumbling Bridge to A977 at Crook of Devon Sewage Works.	1.7	NT022997
FSWY/107		Naemoor Road west of Lendrick Muir to Yetts of Muckhart, Clacks.	0.2	NO019001
FSWY/109		Fossoway School Millennium Walk Project (Ashgrove to new bridge over River Devon).	0.7	NO034006
FSWY/117		Path east of Pitfar Lodge to Lambhill via Pitfar.	1.7	NT007964
FSWY/123		Lendrick Hill ascent path from Glendey Burn parking area.	2.5	NO013039
FSWY/130		Link path from A91 at Hallhill, east of Carnbo, to bend on road to Dalqueich.	0.5	NO058034
FSWY/131		Path from minor road west of Carsehall (Loop Road) to Gelvan, via Hoods Hill.	1.7	NO045012
FSWY/134		Disused railway north of Wood of Coldrain to minor road west of Wester Coldrain.	2.5	NO076007
FSWY/140		Old Saline Road at Blairingone.	0.3	NS985966
FSWY/141		Loop path at Powmill Cottage via Craigton and disused railway.	2.1	NT014985

CP Code	RoW Code	Description of Path	Length (km)	Grid Ref
FSWY/146		Footway, Vicar's Bridge Road, Blairingone, from Main Street to Ladieshall.	0.2	NS984968
FSWY/148		A977 footway from Gartwhinzean Feus through Powmill & Crook of Devon to Loop Road, Drum.	4.8	NT029992
FSWY/151		Off road path by A823 opposite Rumbling Bridge Nursing Home.	0.2	NT015996
FSWY/153		Braelangwell on Vicar's Bridge Road, Blairingone to River Devon via Boghall, Clackmannanshire.	0.3	NS981971
FSWY/156		A91 at Grace Cottage, Carnbo, to Waterhead Bridges.	2.0	NO052039
FSWY/157		Footway, Grace Cottage, Carnbo, to Carnbo Community Centre.	0.8	NO058032
FSWY/164		Ladieshall, Vicar's Bridge Road, Blairingone to B913 by Doll.	0.2	NS982969
FSWY/170		Vicar's Bridge Road at Palace Brae to River Devon & B913 at Rackmill House, Clackmannanshire.	0.4	NS982978
FSWY/182		Forest paths, B934 at Littlerig parking area to Middle Rigg by Stronachie.	5.1	NO029080

Glenfarg Community Council

Number of Core Paths: 12 Length of Core Paths: 14 km

CP Code	RoW Code	Description of Path	Length (km)	Grid Ref
GLFG/1	41/1	Wallace Road: Lochelbank to West Dron.	2.3	NO129132
GLFG/10	41/10	Yellowhill Road, from Pitillock access track to Burnside, Fife, via Bannaty.	0.6	NO150099
GLFG/100		Church Brae to Hilton of Duncrievie.	0.5	NO129100
GLFG/101		Duncrievie to above old Hilton of Duncrievie quarries.	0.7	NO132094
GLFG/104		Glenfarg (opposite Ladeside) to Balcanquhal road via Arngask.	0.8	NO138105
GLFG/105		Paris Bridge to Arngask.	0.8	NO139109
GLFG/106		Wallace Road to Deuglie-Ardargie road, via Lochelbank Hill.	2.8	NO112131
GLFG/108		Off road path, Wallace Park to Duncrievie.	0.8	NO134099
GLFG/109		Link path, B996 to Duncrievie Road (north of Calfford Brae).	0.4	NO136097
GLFG/110		Link path to Duncrievie off road path (in woodland).	0.2	NO135097
GLFG/111		Footway, Ladeside & Church Brae, Glenfarg.	0.6	NO132103
GLFG/114		Wester Deuglie to Black Craigs via Craighead.	3.3	NO094114

Glenlyon & Loch Tay Community Council

Number of Core Paths: 12 Length of Core Paths: 32 km

CP Code	RoW Code	Description of Path	Length (km)	Grid Ref
LTAY/2	11/2	Innerwick to Carie.	4.3	NN586494
LTAY/4	14/4	Path over Duneaves Suspension Bridge near Fortingall.	0.6	NN749468
LTAY/102		Ben Lawers Nature Trail.	1.7	NN610382
LTAY/106		Invervar to Camusvrachan via Roromore.	6.7	NN644476
LTAY/107		Link to Drummond Hill lower path at Easter Auchtar.	0.4	NN725458
LTAY/108		Link to Drummond Hill lower path at Kinigallin.	0.6	NN758470
LTAY/112		Link to Drummond Hill lower path at Fearnan.	0.9	NN729445
LTAY/113		Drummond Hill lower path (north).	6.1	NN748465
LTAY/114		Drummond Hill - link path over hill.	2.4	NN761464
LTAY/115		Pubil to Glen Lochay, Stirling.	3.1	NN453405
LTAY/116		Bridge of Balgie to Camusvrachan via Balmenoch.	4.6	NN598470
LTAY/118		Public road to lint mill at Invervar.	0.1	NN665482



Inchture Community Council

Number of Core Paths: 30 Length of Core Paths: 48 km

CP Code	RoW Code	Description of Path	Length (km)	Grid Ref
ITUR/1	45/1	Glen of Rait road via Gasconhall & Shanry to road south of Dalreichmoor.	3.2	NO206269
ITUR/50	45/1	Minor road north of Arnbathie via Shien Hill to minor road north of Evelick Castle.	3.2	NO180264
ITUR/101		Tay Estuary path from Templehall crossing via Templehall to Powgavie.	1.7	NO296260
ITUR/102		Knapp Den loop path from Rossie Priory North Lodge.	2.6	NO275317
ITUR/103		B953 at Baledgarno to West Lodge, Abernyte.	1.7	NO272306
ITUR/104		Rossie lake circular path, from Baledgarno.	1.3	NO278299
ITUR/105		Woodland path north of Rossie Lake by Baledgarno Burn.	0.5	NO278298
ITUR/107		B953 at Baledgarno to Ballindean.	1.1	NO270299
ITUR/108		Ballindean circuit, Ballindean Farm via Hilltown to Wester Ballindean.	1.6	NO261294
ITUR/111		Wester Ballindean to minor road east of Pitmiddle.	0.9	NO254295
ITUR/118		Kinnaird Castle to Woodburnhead- Sunnyhall Den.	1.2	NO236293
ITUR/120		High Carse Road south of Flawcraig via Woodwell & Franklyden to Southtown of Bandirran.	2.9	NO229283
ITUR/121		Rait westwards to High Carse Road.	0.8	NO229269
ITUR/124		Link to Pole Hill from ITUR/50.	0.7	NO193263
ITUR/126		Kinnaird to Abernyte road via Pitmiddle.	2.1	NO246293

CP Code	RoW Code	Description of Path	Length (km)	Grid Ref
ITUR/129		B953 via Stockmuir to Over Buttergask Cottages.	1.5	NO241328
ITUR/132		B953 by Balhill to Montague.	1.8	NO184286
ITUR/134		Southtown of Bandirran to Kinnaird via Franklyden.	2.5	NO215296
ITUR/135		Link from Woodwell to Franklyden path to Woodburnhead.	0.7	NO227295
ITUR/140		Pitmiddle Wood loop path, accessed from B953 east of Tullach Ard.	5.2	NO227308
ITUR/141		Pitmiddle Wood cross route by Hoole Hill.	0.6	NO228309
ITUR/142		Woodburnhead to Pitmiddle Wood loop	0.7	NO230299
ITUR/143		Orchard Way by Maggie Duncan Close south via by burn & track to sw of Moncur to Glebe Park	2.6	NO284286
ITUR/145		Abernyte to B953 near Balloleys via Whitehills.	2.9	NO246315
ITUR/147		Field circuit south & east of Kinnaird, by Inchmartine Pow.	1.2	NO249283
ITUR/156		Footway, Flower of Monorgan Close.	0.3	NO283286
ITUR/157		Field edge link to ITUR/143 south and east of Moncur, Inchture to A90 footway to Huntly Burn and LFGN/140	1.0	NO284291
ITUR/161		New path, Horse Gage/Black Devon Place.	0.2	NO284284
ITUR/162		Moncur Rd to Flower of Monorgan	0.1	NO281287
ITUR/163		B953 at disused quarry to Dunsinane Hill.	1.1	NO218316

Invergowrie & Kingoodie Community Council

Number of Core Paths: 13 Length of Core Paths: 9 km

CP Code	RoW Code	Description of Path	Length (km)	Grid Ref
INGI/1	52/1	Main Street to Greystane Terrace, Invergowrie.	0.2	NO347304
INGI/3	52/3	Kingoodie Quarry: Falkland Place to Braehead Road.	0.2	NO340294
INGI/5		Coastal loop path, railway bridge at Invergowrie Station to Inverbay.	0.3	NO348297
INGI/7	52/7	Errol Road to A90 footway via Braehead Road.	1.5	NO339300
INGI/8	52/8	Errol Road to A90 footway at Petrol Station via SCRI.	1.0	NO341300
INGI/10		Coast path, Station Road railway bridge to Errol Road by Kingoodie.	0.9	NO345296
INGI/16	52/16	Errol Road at Dryburgh Terrace via SCRI to INGI/7.	0.9	NO342299
INGI/101		Kingoodie Quarry loop path.	0.5	NO339294
INGI/102		SCRI western loop path.	1.0	NO336298
INGI/104		Link path north of SCRI glasshouses (INGI/7 to INGI/8).	0.4	NO339300
INGI/110		A90 footway, Main Street at TA Centre to Mylnefield Gardens access road.	1.4	NO337304
INGI/111		Swallow Path, Mill Road Invergowrie via underpass to Swallow Hotel, Dundee.	0.1	NO345306
INGI/113		Errol Road footway, from SCRI access road to railway bridge.	0.3	NO343295

Kenmore & District Community Council

Number of Core Paths: 16

Length of Core Paths: 36 km

CP Code	RoW Code	Description of Path	Length (km)	Grid Ref
KENM/2	15/2A	Falls of Acharn circular path via The Hermitage. Rob Roy Way Alternative.	1.7	NN756434
KENM/15	25/15	Ardtalnaig to Dunan. Rob Roy Way.	7.9	NN722366
KENM/50	15/2B	Queens Drive: Upper Falls of Acharn to Quaich road on Braes of Taymounth. Rob Roy Way Alternative.	3.7	NN770439
KENM/107		Queens Drive, Tombuie Cottage to Tullichuil. Rob Roy Way Alternative.	1.9	NN792452
KENM/125		Eastern access track to Drummond Hill lower circuit (near Rustic Lodge).	0.7	NN786477
KENM/126		Drummond Hill lower path (Rustic Lodge to Fearnan).	6.6	NN759462
KENM/127		Link to Drummond Hill lower circuit from Rock Lodge near Chinese Bridge.	0.5	NN782470
KENM/128		Link to Drummond Hill lower path from road by Mains of Taymouth.	1.5	NN770460
KENM/131		Kenmore to Chinese Bridge (the Gallops).	1.7	NN776461
KENM/132		Tay riverside path west of Taymouth Castle to A837 at Newhall.	1.4	NN788465
KENM/133		Tay riverside path, Kenmore to Chinese Bridge.	2.1	NN777461
KENM/134		Kenmore to Taymouth Castle driveway at Allt a'Bhealaich bridge.	2.5	NN780459
KENM/135		A827 at Quaich road junction to Croft na Caber.	0.6	NN772450
KENM/138		Riverside path, Rock Lodge & Chinese Bridge to Drummond Cottage.	1.6	NN783470

Kenmore & District Community Council (continued)

Number of Core Paths: 16 Length of Core Paths: 36 km

CP Code	RoW Code	Description of Path	Length (km)	Grid Ref
KENM/142		Drummond Hill lower path (north) above Fearnan.	0.9	NN729449
KENM/143		A827 Footway, Quaich road to Mains of Taymouth, Kenmore.	0.9	NN772454

Kettins Community Council

Number of Core Paths: 21

Length of Core Paths: 27 km

RoW Code	Description of Path	Length (km)	Grid Ref
22/1	Millhaugh to Hallyburton West Lodge, via Kettins Burn.	1.2	NO240384
22/3	Schoolhouse to the Village Green & Kettins Bridge.	0.2	NO238390
21/7	Burnside Walk, Greenburns to Coupar Angus.	0.6	NO233398
	Gaskhill Wood, Balloglack Cottage & lower forest track.	1.8	NO239352
	Gaskhill Wood, summit of Gask Hill and western descent path to lower forest track.	2.8	NO237349
	East Lodge to West Lodge, Lintrose.	1.0	NO225378
	Path from Beechwood Cottage, Kettins, to minor road north of Markethill.	0.5	NO231391
	Path from Newtyle Road, Kettins to minor road south of Greenburns.	0.8	NO235393
	Loop northwest of Mains of Hallyburton, from Burn Bank, Kettins to near Knollhead Farm.	1.5	NO244391
	Disused railway west of West Ardler (to burn crossing only).	1.2	NO248412
	West Ardler to Stobcross-Woodside path crossing disused railway.	0.7	NO253416
	East Kinnochtry Farm to minor roads near Hillfoot and Peattie Farm Cottages.	1.7	NO218357
	Northballo Hill lower track (north), Ballo Glack to Laird's Loch.	2.3	NO251354
	22/1 22/3	22/1 Millhaugh to Hallyburton West Lodge, via Kettins Burn. 22/3 Schoolhouse to the Village Green & Kettins Bridge. 21/7 Burnside Walk, Greenburns to Coupar Angus. Gaskhill Wood, Balloglack Cottage & lower forest track. Gaskhill Wood, summit of Gask Hill and western descent path to lower forest track. East Lodge to West Lodge, Lintrose. Path from Beechwood Cottage, Kettins, to minor road north of Markethill. Path from Newtyle Road, Kettins to minor road south of Greenburns. Loop northwest of Mains of Hallyburton, from Burn Bank, Kettins to near Knollhead Farm. Disused railway west of West Ardler (to burn crossing only). West Ardler to Stobcross-Woodside path crossing disused railway. East Kinnochtry Farm to minor roads near Hillfoot and Peattie Farm Cottages.	Code 22/1 Millhaugh to Hallyburton West Lodge, via Kettins Burn. 22/3 Schoolhouse to the Village Green & 0.2 Kettins Bridge. 21/7 Burnside Walk, Greenburns to Coupar Angus. Gaskhill Wood, Balloglack Cottage & 1.8 lower forest track. Gaskhill Wood, summit of Gask Hill and western descent path to lower forest track. East Lodge to West Lodge, Lintrose. Path from Beechwood Cottage, Kettins, to minor road north of Markethill. Path from Newtyle Road, Kettins to minor road south of Greenburns. Loop northwest of Mains of Hallyburton, from Burn Bank, Kettins to near Knollhead Farm. Disused railway west of West Ardler (to burn crossing only). West Ardler to Stobcross-Woodside path crossing disused railway. East Kinnochtry Farm to minor roads near Hillfoot and Peattie Farm Cottages. Northballo Hill lower track (north), Ballo Glack to Laird's Loch.

Kettins Community Council (continued)

Number of Core Paths: 21 Length of Core Paths: 27 km

CP Code	RoW Code	Description of Path	Length (km)	Grid Ref
KTNS/127		Northballo Hill upper circuit east, accessed from southern entry to forest.	2.0	NO252353
KTNS/128		Northballo Hill upper circuit west.	1.4	NO253353
KTNS/131		A923 Tullybaccart car park to Laird's Loch.	0.9	NO260358
KTNS/132		A923 footway, Coupar Burn to Ardler road.	0.3	NO227392
KTNS/135		A923 Tullybaccart car park to Lundie Craigs (southern link, via Angus paths).	0.5	NO263362
KTNS/136		Path from forest track in Lundiecraigs Wood to Lundie Craigs (in Angus).	0.3	NO277379
KTNS/137		Easter Leys to road north of Purlend Cottage via Hillpark Wood.	3.2	NO261383
KTNS/138		Forest track to Lundie Craigs (northern link in Lundiecraigs & Drumsuldry Woods via Angus paths).	2.0	NO272378

Killiecrankie & Fincastle Community Council

Number of Core Paths: 15

RoW Code	Description of Path	Length (km)	Grid Ref
10/5	Blair Atholl to Glen Fincastle.	2.0	NN868624
10/6	Tressait by Loch Tummel Inn to Loch Bhac & Glen Garry.	2.0	NN817609
51/19	Killiecrankie Path: Coronation Bridge via Linn of Tummel to Garry Bridge.	2.4	NN909606
51/19	Bealach Path: Garry Bridge to Killiecrankie Visitor Centre, Cairngorms NP.	1.5	NN915617
	Killiecrankie Path: B8079 in Pass of Killiecrankie, beneath viaduct to forest track beneath Craigower.	1.4	NN918614
	Killiecrankie Path: footway on B8079 south of Killiecrankie Visitor Centre, Cairngorms NP.	0.6	NN917621
	Path to Allt Girnaig from B8079 at The Retreat, Cairngorms NP.	1.4	NN923647
	Glen Girnaig path from Old Faskally to Allt Girnaig.	2.6	NN925642
	Allean Forest Path (east) from car park on B8019.	2.3	NN859601
	Link path to Bealach path at Loch a'Choire.	0.6	NN941623
	Allean Forest Paths, central path linking to path to Glen Fincastle.	2.7	NN853610
	Bealach Path: From opposite Killiecrankie Visitor Centre via Old Faskally & Water Works to Bealach.	3.9	NN928626
	10/5 10/6 51/19	10/5 Blair Atholl to Glen Fincastle. 10/6 Tressait by Loch Tummel Inn to Loch Bhac & Glen Garry. 51/19 Killiecrankie Path: Coronation Bridge via Linn of Tummel to Garry Bridge. 51/19 Bealach Path: Garry Bridge to Killiecrankie Visitor Centre, Cairngorms NP. Killiecrankie Path: B8079 in Pass of Killiecrankie, beneath viaduct to forest track beneath Craigower. Killiecrankie Path: footway on B8079 south of Killiecrankie Visitor Centre, Cairngorms NP. Path to Allt Girnaig from B8079 at The Retreat, Cairngorms NP. Glen Girnaig path from Old Faskally to Allt Girnaig. Allean Forest Path (east) from car park on B8019. Link path to Bealach path at Loch a'Choire. Allean Forest Paths, central path linking to path to Glen Fincastle. Bealach Path: From opposite Killiecrankie Visitor Centre via Old Faskally & Water	10/5 Blair Atholl to Glen Fincastle. 2.0 10/6 Tressait by Loch Tummel Inn to Loch Bhac & Glen Garry. 51/19 Killiecrankie Path: Coronation Bridge via Linn of Tummel to Garry Bridge. 51/19 Bealach Path: Garry Bridge to Killiecrankie Visitor Centre, Cairngorms NP. Killiecrankie Path: B8079 in Pass of Killiecrankie, beneath viaduct to forest track beneath Craigower. Killiecrankie Path: footway on B8079 south of Killiecrankie Visitor Centre, Cairngorms NP. Path to Allt Girnaig from B8079 at The Retreat, Cairngorms NP. Glen Girnaig path from Old Faskally to Allt Girnaig. Allean Forest Path (east) from car park on B8019. Link path to Bealach path at Loch a'Choire. Allean Forest Paths, central path linking to path to Glen Fincastle. Bealach Path: From opposite Killiecrankie Visitor Centre via Old Faskally & Water

Killiecrankie & Fincastle Community Council (continued)

Number of Core Paths: 15 Length of Core Paths: 35 km

CP Code	RoW Code	Description of Path	Length (km)	Grid Ref
KCKI/122		Craig Fonvuick path from Balrobbie Farm access track to road near Fonvuick.	3.5	NN909623
KCKI/125		Loch Bhac to Glen Fincastle via Lochan na Leathain.	5.9	NN843619
KCKI/126		Allean Forest Paths (west) to kiln & viewpoint & linking to KCKI/117.	2.0	NN853603

Kinross Community Council

Number of Core Paths: 15

Length of Core Paths: 14 km

CP Code	RoW Code	Description of Path	Length (km)	Grid Ref
KROS/3	46/3	High Street via Auction Mart to Boathouse access road.	0.4	NO119017
KROS/100		Loch Leven Heritage Trail, Kirkgate Park to North Queich bridge.	2.2	NO129027
KROS/105		Gallowhill Road footway, A922 to Ladeside.	1.1	NO111036
KROS/107		Golf Course path, St Paul's Church to B996 at Green Hotel.	0.7	NO117028
KROS/108		A922 footway, Loch Leven Health Centre to Auld Mart Road.	0.7	NO116037
KROS/109		Gallowhill Road to Springfield Road at playground.	0.8	NO111031
KROS/110		Lochside path, Kirkgate Park (from eastern playground).	0.7	NO124018
KROS/111		Lochside path from Boathouse parking area to Kirkgate Park.	0.4	NO122018
KROS/114		Sunnypark to Loch Leven Heritage Trail, beside Ury Burn.	1.6	NO123033
KROS/115		Middle Balado to disused railway.	0.9	NO095020
KROS/116		Disused railway, Waterside to Middle Balado path.	1.3	NO090014
KROS/117		Craigton Bents - Cockairney - Drum Plantation.	2.4	NT096997
KROS/127		Station Road to Bowton Road at Kinross Primary School.	0.2	NO114023
KROS/128		Old Road west of Middle Balado to Balado Crossroads.	0.8	NO089023
KROS/131		Footway on Burns-Begg Street	0.1	NO119020

Letham Community Council

Number of Core Paths: 3 Length of Core Paths: 2 km

CP Code	RoW Code	Description of Path	Length (km)	Grid Ref
LTHM/1	2/1	Towns Lade Cycleway: Caledonian Road to Crieff Road.	0.8	NO110241
LTHM/13	34/13	Old Gallows Road, Fittis Road to A9.	0.3	NO082237
LTHM/100		Western edge path, Old Gallows Road to West Mains Avenue.	1.1	NO084242

Longforgan Community Council

Number of Core Paths: 17

CP Code	RoW Code	Description of Path	Length (km)	Grid Ref
LFGN/3	53/3	Path from Castle Road to Station Road via Westbank Road.	0.8	NO310298
LFGN/14	53/14	Dron via Redmyre sheepfolds to minor road north of Littleton.	3.8	NO283336
LFGN/100		Castle Road footway from Main Street to West Acres.	0.6	NO306298
LFGN/103		Tay Estuary path from Templehall crossing via Templehall to Powgavie.	2.7	NO309274
LFGN/105		Station Road footway from Main Street to Rosamund Pilcher Drive.	0.3	NO313299
LFGN/106		Path from Main Street to Westbank Road.	0.2	NO310299
LFGN/107		West Bank to road south of East Bank, Castle Huntly Holdings.	1.0	NO313295
LFGN/110		Road south of East Bank to Bogle Bridge, Castle Huntly Holdings.	1.8	NO310290
LFGN/113		A90 at Craigdallie Cottage via West Pilmore and rail underpass to coast road west of Kingoodie.	1.6	NO327298
LFGN/115		A90 footway from Main Street Longforgan to Mylnefield Gardens access road.	1.5	NO323303
LFGN/116		Huntly Wood paths & access track from minor road north of Longforgan.	2.0	NO310305
LFGN/119		Main Street footway from junction with Castle Road & through underpass.	0.5	NO307300

Longforgan Community Council (continued)

Number of Core Paths: 17 Length of Core Paths: 24 km

CP Code	RoW Code	Description of Path	Length (km)	Grid Ref
LFGN/126		LFGN/14 north of sheepfolds, running southwest to Redmyre then northwest to Littleton	2.5	NO276335
LFGN/137		Off road path from North Lodge, Castle Huntly to Bogle Bridge.	0.6	NO304293
LFGN/138		Main Street footway from turning circle at east end to Castle Road.	0.8	NO312301
LFGN/140		A90 footway from Longforgan underpass to Huntly Burn.	2.0	NO297297
LFGN/141		West Den of Balruddery, Cleekmin to Fifebanks.	1.0	NO308320

Luncarty, Redgorton & Moneydie Community Council

Number of Core Paths: 23

Length of Core Paths: 30 km

CP Code	RoW Code	Description of Path	Length (km)	Grid Ref
LUNC/2	36/2	Riverside path from Almond Bridge via The Hatton to Luncarty Tayview road.	4.1	NO099280
LUNC/28	34/28	Cairnton Cottage to Kirkhall Road, Almondbank.	1.0	NO070268
LUNC/100		Path junction south of Fairview to The Hatton.	0.8	NO100289
LUNC/101		Old A9 at Almond Bridge.	0.2	NO094265
LUNC/102		A9 off road: Luncarty commuter cycle route, Scarth Road to Almond Bridge.	3.0	NO094280
LUNC/103		Scarth Road, Luncarty (from Main Road to Woodside).	0.2	NO095294
LUNC/105		B8063 - Battleby main driveway - Garden Cottage - Battleby Farm - B8063.	0.9	NO089291
LUNC/112		Mill lade footbridge to Tayview Road at Tayview House.	0.3	NO102296
LUNC/113		Almond Bridge to Gelly Burn by Almondbank via Berthapark.	2.7	NO082265
LUNC/114		Redgorton House (Manse) to A9 by Fourmilehouse.	1.0	NO089284
LUNC/115		Link to riverside path from A9 cycleway, north of Bertha Roman Fort.	0.2	NO096271
LUNC/116		Link from Hatton Road to Tayview road.	0.3	NO099291
LUNC/117		Fairview at Wilmarean via Tayview House to Sewage Works.	1.3	NO098295
LUNC/119		Fairview to A9 north of Railway Cottages.	0.3	NO094288
LUNC/121		B8063 via Main Road Redgorton to A9.	0.5	NO090286

Luncarty, Redgorton & Moneydie Community Council (cont)

Number of Core Paths: 23 Length of Core Paths: 30 km

CP Code	RoW Code	Description of Path	Length (km)	Grid Ref
LUNC/122		B8063 west of Battleby via Cramflat to A9 near Northleys.	2.6	NO085299
LUNC/123		B9099 at Ordie Burn under viaduct to A9 near Northleys.	0.4	NO092306
LUNC/124		Pitmurthly via Redgorton House (Manse) to A9 opposite Belvedere.	1.2	NO087282
LUNC/125		Path from LUNC/122 south of Northleys via standing stones, Gellybanks and Tophead.	3.2	NO083314
LUNC/127		Path from Marshall Way via Woodside to Scarth Road.	0.5	NO095296
LUNC/129		Gourdiehill to Saddlebrae Wood via Blackhill.	4.0	NO049312
LUNC/133		B9099 footway in Luncarty, Marshall Way to bridge over Ordie Burn.	0.7	NO094302
LUNC/134		Maxtone Court to Tayview road.	0.2	NO100297

Meigle & Ardler Community Council

Number of Core Paths: 18 Length of Core Paths: 17 km

CP Code	RoW Code	Description of Path	Length (km)	Grid Ref
MEGL/2	20/2	Tree Back Lane from The Square, Meigle, to A94 opposite Glenluie.	0.6	NO284446
MEGL/13	21/13	Track from Woodside crossing Mill Burn, towards Arthurstone, Ardler.	0.4	NO258423
MEGL/101		East Camno to South Lodge Belmont via Mains of Belmont.	1.1	NO286430
MEGL/103		Belmont to East Lodge, Belmont via The Stables.	0.7	NO287439
MEGL/109		B954 footway, playing fiield entrance to East Lodge, Belmont.	0.6	NO289439
MEGL/112		Dundee Road at West Acre via Meigle Country House to Fullarton road.	0.9	NO293440
MEGL/114		Forfar Road at Gynack to Meigle Country House, east of old railway route.	0.7	NO292444
MEGL/123		Playing fiield path, Belmont Castle to Dundee Road.	0.4	NO288440
MEGL/124		Ardler Road to Tree Back Lane via Meigle Victory Park.	0.4	NO284443
MEGL/125		Alyth Road beside Meigle Burn to Forfar Road at Fullarton.	0.6	NO289447
MEGL/126		Meigle Burn path, northeast of Arthurstone.	1.3	NO268433
MEGL/127		Longleys to Meigle Burn path.	0.5	NO268435
MEGL/128		A94 footway, Arthurstone to Tree Back Lane.	3.3	NO268438

Meigle & Ardler Community Council (continued)

Number of Core Paths: 18 Length of Core Paths: 17 km

CP Code	RoW Code	Description of Path	Length (km)	Grid Ref
MEGL/129		Disused railway, Bentham Street to Camno Crossing, Angus.	1.3	NO270420
MEGL/133		River Isla path eastwards from 550m south of Boat of Bardmony to riverside woodland northwest of Kings of Kinloch.	2.6	NO253445
MEGL/135		Mill Burn by Wellington Row, round rear of Arthurstone Gardens to A94.	1.1	NO262429
MEGL/136		Wood path, Main Street, Ardler to Mill Burn.	0.7	NO264424
MEGL/137		Woodland path east of Franklin Street, Ardler, to disused railway.	0.2	NO267420

Methven Community Council

Number of Core Paths: 44

Length of Core Paths: 62 km

CP Code	RoW Code	Description of Path	Length (km)	Grid Ref
METH/1	2/1	Towns Lade Path, western end, including part of Bleacher's Way.	0.7	NO073255
METH/2	2/2	Tay & Almond Riverside path, Double Dykes to Main Street, Almondbank at bowling green.	2.1	NO073258
METH/3	34/3	Drumbauchly Farm to Logiealmond Road.	1.3	NO019268
METH/6	34/6	Church Road to The Square, Methven - Old Buchanty Road.	0.1	NO025259
METH/8	34/8	Main Street, Methven at Methven Arms to Mains of Tippermallo.	1.3	NO026253
METH/11	34/11	River Almond at Huntingtower Cottages to Huntingtower Haugh.	0.5	NO075257
METH/13	34/13	Old Gallows Road west of A9.	0.6	NO078237
METH/15	34/15	Ruthvenpark Path, A85 west of Huntingtower Park to Newhouse Farm and path beside A9 to Glendevon Farm Cottages.	1.4	NO081243
METH/16	34/16	Newhouse Path, Newhouse Farm to Parkneuk.	0.7	NO078243
METH/19	34/19	Huntingtower Path, Grey Row to West Huntingtower.	0.7	NO076252
METH/21	34/21	Old Gallows Road to Huntingtower (Tibbermore road).	1.2	NO073242
METH/22	34/22	River Almond Path from Dalcrue bridge via West Cromwell Park, to Braehead, Almondbank.	2.7	NO054273
METH/22	34/22	River Almond Path from Dalcrue bridge via West Cromwell Park, to Braehead,	2.7	NO054273



Methven Community Council (continued)

Number of Core Paths: 44 Length of Core Paths: 62 km

CP Code	RoW Code	Description of Path	Length (km)	Grid Ref
METH/27	34/27	Bridgeton Farm south of Gelly Burn to LUNC/28.	0.7	NO067267
METH/28	34/28	Bridgeton circuit, Kirkhall Road to Pitcairnfield Place via Gelly Burn.	1.5	NO068263
METH/43	34/43	Main Street, Almondbank to Black Bridge.	0.2	NO066257
METH/50	34/50	College Road to The Square, Methven.	0.1	NO024259
METH/51	34/19B	Huntingtower path, link to Huntingtower Haugh road.	0.2	NO074250
METH/53	34/1	College Road to Headdykes of Newbigging.	0.9	NO021265
METH/54	34/8	Loop at Burnside, south of sewage works to Saw Mill/Coachworks.	0.6	NO019251
METH/58	2/1	Off road link (Towns Lade Walk), west of Grey Row.	0.3	NO077254
METH/63	27/22	Westend to Roman Road at Clathy.	0.8	NN985194
METH/64	27/23	Witch Knowe to Clathy.	0.6	NN995196
METH/101		Almondbank at Horsemill, Scroggiehill to Methven Wood east of Castle Farm.	2.1	NO056263
METH/103		Almondbank at East Drive via Lochend Cottage to Methven Wood east of Castle Farm.	2.1	NO056260
METH/105		Dalcrue Bridge via Lynedoch Cottage & Bessie Bell & Mary Gray's Graves to B8063 west of Murrayfield.	4.8	NO037292
METH/106		Gelly Burn path, Bridgeton Farm west to 'The Strip' path.	0.6	NO062271

CP Code	RoW Code	Description of Path	Length (km)	Grid Ref
METH/109		Bleachers Way to River Almond via Huntingtowerfield Farm.	0.5	NO071255
METH/114		A85 at West Lodge, Methven Castle to Methven Wood via Castle Farm.	1.3	NO042261
METH/122		Methven at Culdeesland Road to Kinnon Park.	1.7	NO034253
METH/123		A85 footway, Culdeesland Road to West Lodge Methven Castle.	0.8	NO032259
METH/126		Tibbermore road (100m from A85) to Mains of Tippermallo, via Kinnon Park.	2.3	NO038248
METH/128		Station Road (Methven) footway from Main Street to James Street.	0.3	NO023257
METH/130		B8063 at Milton Burn - Kipney - Creagan Soilleir - Girron - A922.	7.5	NN947316
METH/131		Old Gallows Road & woodland circuit south of Southton of Blackruthven.	1.2	NO072236
METH/135		Den of Keillour road via Keillour Lodge to track to North Cassochie (excludes South Cassochie access road).	2.4	NN987261
METH/136		Needburn Farm southwest then southeast to Burnside at sewage works.	0.9	NO020254
METH/137		Link path, Burnside path to Tippermallo path.	1.0	NO022252
METH/140		Footway, Braehead to The Inn, Pitcairngreen.	0.3	NO064268
METH/141		Balgowan to A85 near garage, via Newrow Lodge.	2.7	NN982230

Methven Community Council (continued)

Number of Core Paths: 44 Length of Core Paths: 62 km

CP Code	RoW Code	Description of Path	Length (km)	Grid Ref
METH/148		Link route, Tibbermore road to Almondbank Filling Station.	0.2	NO070249
METH/158		Ferneyfold to Balgowan Lime Store via Drumharvie.	3.5	NN981214
METH/160		Old Roman Road west of Gask, past Muir o'Fauld.	2.3	NN974189
METH/162		Cairnie Braes (old A9), Dalreoch Bridge to Cairnie Cottage.	2.7	NO014184
METH/163		Dalcrue at Haggs Cottages to Logiealmond road north of Cleanhill.	2.5	NO033277

Mid Atholl, Strathtay & Grandtully Community Council

Number of Core Paths: 23

Length of Core Paths: 56 km

CP Code	RoW Code	Description of Path	Length (km)	Grid Ref
MASG/1	16/1	Ballinluig Inn to Tulliemet Road.	0.3	NN978526
MASG/2	16/2	Disused railway, A827 west of Little Ballinluig to B898 at Haugh of Grandtully. Rob Roy Way.	2.2	NN915529
MASG/5	16/5	Sunnybank to Recreation Ground.	0.2	NN976525
MASG/6	51/6	Strathtay to Pitlochry. Rob Roy Way.	3.4	NN920546
MASG/50	18/6A	Dunkeld to Kirkmichael: Loch Ordie to Lochan Oisinneach via Lochan Oisinneach Mor.	4.7	NO033542
MASG/100		Top of the Hill Trail, car park near King's Stables to 1km SE of Dunfallandy Hill summit.	3.0	NN961536
MASG/101		Top of the Hill Trail, Logierait Wood.	2.1	NN958542
MASG/103		Granny Pine Trail from car park near King's Stables by Logierait.	2.4	NN965528
MASG/104		Ballinluig opposite Braeside Road to Dalcapon road opposite Craigbea access track.	1.1	NN980533
MASG/107		Main Road, Ballinluig via St Cedd's Road & east to MASG/104.	0.7	NN977530
MASG/108		Lodge west of Milton of Tulliemet to Lochan Oisinneach Mor via Tulliemet House.	5.9	NO011541
MASG/111		A827 footway, Logierait to east end of flyover by Ballinluig.	1.0	NN974521
MASG/112		A827 footway, bridge over River Tay at Haugh of Grandtully.	0.4	NN926533

Mid Atholl, Strathtay & Grandtully Community Council (cont)

Number of Core Paths: 23 Length of Core Paths: 56 km

CP Code	RoW Code	Description of Path	Length (km)	Grid Ref
MASG/116		A827 by Duireaskin to Griffin Forest.	1.3	NN890489
MASG/117		Griffin Forest northern loop track, Loch Kennard to Loch Scoly via Loch of Grandtully.	10.8	NN906473
MASG/118		Griffin Forest southern loop track at Loch Scoly.	2.6	NN918474
MASG/119		Griffin Forest Road east of Griffin car park.	1.4	NN891454
MASG/121		A827 at Westpark to Griffin Forest via St Mary's Church & Pitcairn.	2.7	NN890501
MASG/122		Little Ballinluig to Aberfeldy by old railway and riverside. Rob Roy Way.	3.9	NN890517
MASG/124		Sketewan to Castle Dow.	3.0	NN932518
MASG/125		Cycle route on old railway bridge, Logierait to Toll House.	0.6	NN969517
MASG/127		Off road route cycle route, Westhaugh of Tulliemet to Kindallachan.	1.8	NN990507
MASG/128		Roadside path, Grandtully, SCA hut to river egress point. Rob Roy Way.	0.3	NN913532

Milnathort Community Council

Number of Core Paths: 32

Length of Core Paths: 39 km

CP Code	RoW Code	Description of Path	Length (km)	Grid Ref
MTHT/100		Loch Leven Heritage Trail, Burleigh Sands to Pow Burn.	2.5	NO144036
MTHT/101		Loch Leven Heritage Trail, Burleigh Sands car park to North Queich bridge.	0.6	NO132038
MTHT/102		Sewage works access road to Burleigh Road east of The Stackyard.	0.7	NO130042
MTHT/104		Auld Mart Road to A911 by Tarnhill Cottage.	1.6	NO127043
MTHT/106		Path north of A911, Kinross Community Woodland, opposite the Stackyard to Cycle route.	0.6	NO133045
MTHT/107		Old Butter Road, from Chapel Burn bridge to south of Black Hill.	2.1	NO067069
MTHT/109		Blairnathort to Newhill.	2.3	NO127075
MTHT/110		Nether Tillyrie east to Middleton road.	1.0	NO117059
MTHT/111		Cycle route, A911 north of Tarnhill Cottage towards Mawcarse & Arlary.	1.5	NO139050
MTHT/112		Kinross Community Woodland path from Burleigh Sands car park to Cycle route.	0.4	NO133042
MTHT/114		Forest tracks, Black Hill, north & west.	3.1	NO064066
MTHT/116		Bend in road north of Dalqueich Bridge, past disused Touchie quarry to Black Hill forest.	1.8	NO069055
MTHT/117		Bend in road north of Dalqueich Bridge, southwest towards Warroch House, northwest to Waterhead Bridges.	2.7	NO064048
MTHT/119		Stronachie to Mains of Struie.	1.1	NO072087

Milnathort Community Council (continued)

Number of Core Paths: 32

				1 ati 10. 55 mil
CP Code	RoW Code	Description of Path	Length (km)	Grid Ref
MTHT/121		Meikle Seggie to road west of Wester Tillyrie.	0.7	NO102063
MTHT/126		Link to A911 from Loch Leven Heritage Trail west of Orwell Farm.	0.6	NO147040
MTHT/127		A911 west of Orwell to Cycle route east of Arlary.	1.0	NO145048
MTHT/128		Woodland & field edge path north east of Kinross Community Woodland.	0.9	NO136047
MTHT/129		Kinross Community Woodland, upper path.	0.4	NO131046
MTHT/130		Burleigh Burn path, Burleigh Castle to Perth Road.	0.5	NO128048
MTHT/131		Hattonburn path, Middleton road to Netherton road, north of Hattonburn.	1.1	NO125056
MTHT/133		Hattonburn Bridge to North Street (beside motorway).	0.9	NO124051
MTHT/134		Back Burn path, Burleigh Road to disused railway by North Queich.	0.5	NO125044
MTHT/135		Manse Road to Stirling Road, beside motorway.	0.8	NO116048
MTHT/137		Woodland path, east of Tillywhally.	0.5	NO119052
MTHT/139		Route from A911 to Standing Stones north of Orwell.	0.3	NO148043
MTHT/140		A91 footway, Stirling Road west of Carrick to Gallowhill Road at Ballingall Bridge.	1.1	NO109044

Length of Core Paths: 39 km

CP Code	RoW Code	Description of Path	Length (km)	Grid Ref
MTHT/153		Tillyrie Glen - flanks of Tillyrie Hill - former hospital site - roadhead southeast of Athron Hall.	4.6	NO103071
MTHT/156		Burleigh Road footway, Balfour Crescent to Burleigh Castle.	0.3	NO127046
MTHT/158		From forest track, beside Corse Burn, & east bank of Warroch East Burn towards Waterhead.	2.1	NO057057
MTHT/159		A911 footway from Bridgefauld Road to Auld Mart Road.	0.3	NO118042
MTHT/163		Off road link east of Burleigh Castle.	0.1	NO129045



Mount Blair Community Council

Number of Core Paths: 29 Length of Core Paths: 87 km

CP Code	RoW Code	Description of Path	Length (km)	Grid Ref
MTBL/3	18/3	Cateran Trail: Blackcraig Forest, Middleton to A924 at Whitehouse.	5.8	NO118514
MTBL/4	18/4	Cateran Trail: Bridge of Cally to Croft of Blackcraig.	2.6	NO128512
MTBL/5	17/5	Parkhill Walk: Drimmie Road to St Fink road via Hatton.	0.5	NO183474
MTBL/6	18/6A	Kirkmichael to Kindrogan Wood via Middle Balnald.	3.2	NO065597
MTBL/8	18/8	Kirkmichael to Lair via Ashintully.	7.8	NO111616
MTBL/9	18/9	Cateran Trail: Enochdu to Spittal of Glenshee, Cairngorms NP.	7.1	NO078655
MTBL/10	18/10	Cateran Trail: Enochdhu to Kirkmichael.	3.8	NO070613
MTBL/52	18/4	Cateran Trail - Cochrage Muir, Middleton to Bridge of Cally.	2.6	NO142502
MTBL/102		Gleann Fearnach path, A924 to Daldhu, Cairngorms NP.	5.4	NO045661
MTBL/103		Kindrogan Bridge at Enochdhu to A924 in Glen Brerachan.	2.9	NO048630
MTBL/105		Kindrogan Hill path (eastern ascent route).	1.9	NO053621
MTBL/106		River Ardle to Middle Balnaid (south of Balnakilly).	0.9	NO074597
MTBL/108		River Ardle to Rowanhill (north of Balnakilly).	1.1	NO073599
MTBL/115		Old Military Road, Lornty Bridge to Middle Mause.	1.8	NO166478

CP Code	RoW Code	Description of Path	Length (km)	Grid Ref
MTBL/119		Link path south of Balchrochan south west of Kirkmichael to Lochan Oisinneach Mor	6.5	NO059574
MTBL/120		Cateran Trail beside A93 in Bridge of Cally - footway & road.	0.5	NO141515
MTBL/123		Cateran Trail: Crowhill to Dalvey Loch.	4.9	NO093551
MTBL/124		Cateran Trail: The Row, Enochdhu.	0.2	NO062627
MTBL/129		Forest track, Kindrogan Wood south.	3.6	NO043605
MTBL/130		Forest track, Kindrogan Wood east.	4.2	NO047621
MTBL/134		Kindrogan Hill path (western ascent route).	0.8	NO045619
MTBL/135		Forest track, Kindrogan Wood north to Balnald.	2.6	NO039625
MTBL/152		Drimmie Wood, Drimmie Road to West Tullyfergus.	0.7	NO189490
MTBL/156		Craighall Bridge to A93 via Middle Mause (off road path).	2.3	NO172480
MTBL/157		Craighall Gorge: old road.	2.1	NO174481
MTBL/159		Cateran Trail: Dalvey Loch to Kirkmichael.	3.4	NO081585
MTBL/162		A924 at Balmyle to A94 at Craigton via Loch Mharaich.	4.9	NO116566
MTBL/165		A924 at Ballintuim to Cateran Trail at Woodhill.	0.9	NO099546
MTBL/168		Cateran Trail: Cloquhat to Burnside of Drimmie.	2.5	NO164519

Muthill & Tullibardine Community Council

Number of Core Paths: 25 Length of Core Paths: 32 km

CP Code	RoW Code	Description of Path	Length (km)	Grid Ref
MUTH/1	30/1	Queensferry Road to Bishop's Bridge.	1.3	NN872159
MUTH/2	30/2	Muthill Circular Walk, Ancaster Way to Thornhill Street via Newra Wood.	1.7	NN862165
MUTH/11	30/11A	Path from River Earn path via Crosshead of Alichmore to Balloch Road.	0.5	NN854202
MUTH/51	30/11B	River Earn Path in woods behind Garden Centre.	0.3	NN856203
MUTH/100		River Earn Path: Stuart & Waterford Crystal car park to Templemill.	3.4	NN866194
MUTH/101		River Earn Path: Tigh Bhan via Strageath Hall to Templemill.	1.9	NN878181
MUTH/104		Hillhead to Aldonie road at Drumdowie Farm.	1.4	NN860138
MUTH/105		Bennybeg Nature Trail (part of River Earn Path).	1.6	NN864187
MUTH/108		River Earn Path: Sallyardoch Wood (Sewage works to Tigh Bhan).	0.7	NN880174
MUTH/109		Path from River Earn path to Knock Mary.	1.8	NN847202
MUTH/112		Newbigging Farm access track.	0.8	NN850202
MUTH/113		A822 via Lairochs to Lurg Farm.	1.3	NN866149
MUTH/114		River Earn Path: link path, Bennybeg Nature Trail to Findal.	0.4	NN867190
MUTH/118		Lurg Farm to Victoria via Struthill.	1.8	NN851149
MUTH/122		Thornhill Street at Lintibert Strip to Muir of Spot Wood.	0.8	NN869161
MUTH/124		Disused railway at East Third.	0.9	NN921132

CP Code	RoW Code	Description of Path	Length (km)	Grid Ref
MUTH/126		Disused railway, Caerlaverock to Drumness.	1.3	NN897160
MUTH/129		Disused railway, Farmton to Westlands (west of Tullibardine).	2.5	NN911144
MUTH/130		A822 at Drummond Castle East Lodge to Strageath road via old Fintalich quarries.	1.1	NN868183
MUTH/133		A822 at Crosshill via Culdees to Caerlaverock road.	1.5	NN882161
MUTH/135		Footway on Gleneagles to Braco road, A823 at Tullibardine Cottage to west end of Queens Course.	2.3	NN909114
MUTH/138		A822 to Station Road at Lintibert.	0.3	NN870168
MUTH/140		Link path from Newra Wood to Muirside road.	1.1	NN856165
MUTH/143		Link path, Findal to River Earn path.	0.9	NN870194
MUTH/153		Road link between Culdees path and Caerlaverock.	0.7	NN890165



North Inch & Muirton Community Council

Number of Core Paths: 3

Length of Core Paths: 3 km

CP Code	RoW Code	Description of Path	Length (km)	Grid Ref
NINC/100		River Tay path, Tay Street to South Muirton Cottages.	1.6	NO117245
NINC/101		North Inch Circuit (west): War memorial to River Tay path via Bells Sports Centre.	1.4	NO117244
NINC/108		North Inch near Harley Place, link north to River Tay path.	0.2	NO115249

North Muirton Community Council

Number of Core Paths: 4

Length of Core Paths: 4 km

CP Code	RoW Code	Description of Path	Length (km)	Grid Ref
NMUR/2	2/2	Tay & Almond Path: Gowans Terrace to railway bridge over River Almond.	3.0	NO106258
NMUR/100		Bute Drive to Gowans Terrace at running track.	0.3	NO110253
NMUR/101		Bute Drive at Riverside Stadium to Tay and Almond Path at pump house.	0.4	NO111256
NMUR/104		Arran Road to Tay and Almond path, beside railway.	0.5	NO099264

Pitlochry & Moulin Community Council

Number of Core Paths: 37

Length of Core Paths: 42 km

CP Code	RoW Code	Description of Path	Length (km)	Grid Ref
PLRY/1	51/1	Killiecrankie & Craigower Paths: Craiglunie Road to Lower Drumchorry via Balnacraig.	0.7	NN937593
PLRY/2	51/2	Bealach Path: Ben Vrackie path.	4.6	NN946613
PLRY/3	51/3	Link path north of Golf Course Road at The Cuilc.	0.5	NN936589
PLRY/4	51/4	A924 via Cuilc Brae to Lower Drumchorry.	1.1	NN933589
PLRY/6	51/6	Clunie Path: Foss Road, Pitlochry to Strathtay via Middleton of Fonab. Rob Roy Way.	2.6	NN933566
PLRY/9	51/9	Link path in Black Spout Woods, above golf course.	0.3	NN951579
PLRY/11	51/11A	Edradour Path: Black Spout Woods path (east).	0.8	NN951577
PLRY/12	51/12	Moulin & Edradour Paths: Perth Road to Mains of Edradour via Atholl Palace Hotel grounds and Black Spout Wood.	1.5	NN950580
PLRY/13	51/13A	Tomcroy Terrace to Mains of Edradour via Auchnahyle Farm.	0.9	NN952584
PLRY/14	51/14	Moulin Path: path up west side of Kinnaird Burn, from Atholl Palace Hotel grounds.	0.5	NN950581
PLRY/15	51/15	Western link path above golf course.	0.2	NN950579



Pitlochry & Moulin Community Council (continued)

Number of Core Paths: 37

Length of Core Paths: 42 km

CP Code	RoW Code	Description of Path	Length (km)	Grid Ref
PLRY/16	51/16	Moulin Path: Tomcroy Terrace to Kirkmichael Road, Moulin via Caisteal Dubh.	0.9	NN946588
PLRY/17	51/17	Moulin Path: A924 at Wester Kinnaird via Lettochbeg to near Ballinlochan Terrace.	0.7	NN950589
PLRY/19	51/19	Bealach Path, Loch Faskally (north): Clunie Bridge Road to Loch Dun.	2.2	NN926589
PLRY/30	51/30	Killiecrankie Path: Port-na-Craig to Foss Road.	1.2	NN934577
PLRY/33	51/33	Craigower Path - summit circuit.	2.7	NN928602
PLRY/34	51/34	Path on west bank of Moulin Burn, behind Moulin Hotel.	0.1	NN943592
PLRY/50	51/11B	Edradour Path: path on north bank of Edradour Burn, west of Edradour, linking to Black Spout Woods path.	0.5	NN956579
PLRY/52	51/13B	Linking path, Kinnaird Burn near Auchnahyle Farm to Edradour Burn north of Black Spout.	0.6	NN952581
PLRY/55	51/19	Riverside path, Tummel Crescent at car park to Bridge Road at Aldour Bridge.	0.6	NN942576
PLRY/56	51/19	Riverside path, Port-na-Craig dam east to Moulin Burn.	0.6	NN937577
PLRY/59	51/19	Bealach Path: Loch Dunmore to Garry Bridge.	2.6	NN917601
PLRY/65	51/19	Lochside path, Port-na-Craig dam to Lagreach Brae.	1.1	NN934581
PLRY/66	51/33	Killiecrankie & Craigower Paths: Lower Drumchorry via golf course to Craigower	0.9	NN931596

CP Code	RoW Code	Description of Path	Length (km)	Grid Ref
PLRY/100		Craigower & Killiecrankie Paths: forest tracks below Craigower.	1.7	NN923604
PLRY/102		Edradour Path: link path south of Edradour Lodge to Milton of Edradour road.	0.3	NN957581
PLRY/105		Circular path south of Loch Dunmore picnic site.	0.9	NN922589
PLRY/106		Killiecrankie Path: roadway, Balmore to Coronation Bridge.	0.6	NN928582
PLRY/107		Clunie Path: Carra beag, An Suidhe & Creag a' Choire.	6.4	NN926566
PLRY/108		Port-na-Craig Dam linking path.	0.2	NN935577
PLRY/109		Killiecrankie & Clunie Paths: Tummel Crescent to A924 via Burnside Road.	0.5	NN939579
PLRY/110		Killiecrankie & Clunie Paths: Tummel Crescent to Port-na-Craig Road via Tummel footbridge. Rob Roy Way.	0.2	NN940577
PLRY/111		Coronation Bridge footbridge.	0.1	NN928585
PLRY/112		Moulin & Edradour Paths: A924 footway, Ferry Road to Black Spout Woods access road.	1.2	NN945577
PLRY/114		A924 footway at Moulin, Kirkmichael Road south of Moulin Square.	0.1	NN944592
PLRY/118		Link path to Bealach path at Loch a'Choire.	0.6	NN946625
PLRY/120		Bealach Path: from Ben Vorlich Path to Killiecrankie Visitor	1.1	NN940618

Portmoak Community Council

Number of Core Paths: 27 Length of Core Paths: 36 km

CP Code	RoW Code	Description of Path	Length (km)	Grid Ref
PTMK/1	47/1	Dryside Road, Glenlomond to Muirs of Kinnesswood. Kingdom Cycle Route.	1.1	NO168053
PTMK/2	47/2	Dryside Road, A911 at Easter Balgedie to Glenlomond Road.	1.1	NO170040
PTMK/3	47/3	The Michael Bruce Way: path from Townhead Cottage, the Cobbles to A911 at War Memorial near Woodmarch.	1.1	NO179028
PTMK/7	47/7	The Michael Bruce Way: B920 at Scotlandwell via Portmoak Moss to Grahamstone.	1.6	NO180019
PTMK/13	47/13	Well Road, Leven Cottage to Ashtrees Cottage, Wester Balgedie.	0.1	NO165041
PTMK/100		Loch Leven Heritage Trail: Vane Farm car parks to Pow Burn.	7.4	NO165011
PTMK/103		The Michael Bruce Way: Grahamston farm track to Loch Leven Heritage Trail.	1.9	NO171020
PTMK/113		The Michael Bruce Way above Bishop Terrace, to White Craigs.	0.6	NO182032
PTMK/115		Glenlomond to Glen Vale.	3.7	NO181052
PTMK/117		Portmoak Moss path.	0.9	NO179016
PTMK/118		The Michael Bruce Way: A911 near Portmoak Church to Bishopshire Golf Course.	1.1	NO182023
PTMK/120		Kilmagad Wood to Bishop Hill.	2.3	NO185030
PTMK/121		Glen Vale to West Balgothrie, Fife, via Bishop Hill.	5.6	NO198045
PTMK/123		Lomondville to Dryside Road.	1.4	NO161054


CP Code	RoW Code	Description of Path	Length (km)	Grid Ref
PTMK/125		Bishop Terrace to The Michael Bruce Way.	0.2	NO179030
PTMK/126		The Michael Bruce Way: from The Cobbles, behind 'Suilven' to PTMK/3.	0.3	NO178031
PTMK/127		The Cobbles to Kinnesswood play park.	0.1	NO177030
PTMK/128		Bruce Road footway.	0.3	NO177028
PTMK/129		Whitecraigs footway, Bruce Road to War Memorial.	0.3	NO177027
PTMK/131		Findatie picnic area to Loch Leven Heritage Trail.	0.7	NT169992
PTMK/137		Channel Farm to Loch Leven Heritage Trail.	1.1	NO158037
PTMK/138		Wester Balgothrie path at Tongue Burn to Harperleas Reservoir, Fife.	1.1	NO207038
PTMK/141		A911 footway east of Balgedie Toll.	0.3	NO165040
PTMK/142		Fife path link at Harperleas Reservoir.	0.1	NO206053
PTMK/144		A911 footway at Easter Balgedie.	0.2	NO171035
PTMK/146		The Michael Bruce Way. A911 footway, Gamekeepers Road, Kinnesswood to Portmoak Hall.	1.4	NO178025
PTMK/149		The Michael Bruce Way: B920 footway, the Well to Portmoak Moss track.	0.2	NO185015

Rannoch & Tummel Community Council

Number of Core Paths: 21 Length of Core Paths: 96 km

CP Code	RoW Code	Description of Path	Length (km)	Grid Ref
RANN/2	11/2	Carie to Innerwick.	7.0	NN604542
RANN/7	11/7	Rannoch Station to Kingshouse, Highlands.	10.3	NN378564
RANN/8	11/8	Loch Rannoch to Dalwhinnie, Cairngorms NP.	12.9	NN493627
RANN/9	11/9	Loch Rannoch to Dalnaspidal via Annat.	12.7	NN625639
RANN/11	11/11	Road to the Isles from Loch Eigheach.	6.3	NN433603
RANN/51	11/2	Dall to Innerwick.	2.8	NN595556
RANN/100		Craig Varr Path: riverside path Kinloch Rannoch, Mor Crescent to (70m east of) Riverside car park.	0.8	NN666587
RANN/101		Hillside path Kinloch Rannoch, just east of Outdoor Centre to east of Riverside car park.	0.8	NN666588
RANN/102		Dunalastair Millennium Path, Allt Mor Place to Hillside Path via upper Allt Mor bridge.	3.1	NN663592
RANN/104		Bridge of Ericht to Loch Ericht dam.	5.8	NN515605
RANN/106		The Square via picnic area to B846 opposite Health Centre.	0.5	NN660586
RANN/107		The garage (Allt Mor Place) to B846 at Lochside Cottages.	0.6	NN659588
RANN/108		Schiehallion: route to viewpoint below boulder field.	3.5	NN741551
RANN/109		Path to McGregor's Cave and Creag an Tuathanaich via Crossmount.	2.4	NN711581

CP Code	RoW Code	Description of Path	Length (km)	Grid Ref
RANN/112		Bridge of Gaur - Luban Feith a'Mhadaidh - Camghouran	11.8	NN522545
RANN/114		Rannoch Forest path, Allt Camghouran to Dall.	8.1	NN562555
RANN/116		Tummel Bridge to Aqueduct.	2.4	NN751589
RANN/117		Forest link path south of Dall.	2.0	NN588552
RANN/119		Kinloch Rannoch footway, Allt Mor bridge to Health Centre.	0.5	NN660587
RANN/121		Zig zag path, west of Allt Mor.	0.9	NN661591
RANN/122		Craig Varr path.	0.6	NN667594



Scone & District Community Council

Number of Core Paths: 39 Length of Core Paths: 38 km

CP Code	RoW Code	Description of Path	Length (km)	Grid Ref
SCON/1	39/1	Annaty Burn Path, Scone Bridge to Quarrymill.	0.6	NO131255
SCON/3	39/3	Coronation Road: Mayfield to Deuchny Wood.	1.7	NO145247
SCON/4	39/4	Goshen Road Path (from Douglas Road).	0.3	NO140254
SCON/5	39/5	Scone 200 Path: Den Road.	1.1	NO139256
SCON/7	39/7	Scone 200 Path: Two Mile House Path.	0.7	NO153258
SCON/8	39/8	Parkfield Farm Drive to Coronation Road.	0.5	NO145251
SCON/9	39/9	Scone 200 Path: Bonhard Mill Path, Angus Road to Murrayshall Road.	1.6	NO147265
SCON/10	39/10	Muirward Road, A94 at Muirward House to St Martins.	1.1	NO149279
SCON/11	39/11	Muirward Wood Path, Newlands Plantation to Langedge Bridge.	2.1	NO139278
SCON/12	39/12	Highfield Path from Highfield Road.	1.0	NO139272
SCON/13	39/13	Spoutwells Path, Harper Way to Highfield Road.	0.8	NO132269
SCON/14	39/14	The Kirk Road, Scone Wood (north), off Stormont Road.	0.7	NO124267
SCON/15	39/15	Parkside Path, Maidenwells to Wester Bonhard.	1.0	NO161263
SCON/21	39/21	Scone 200 Path: McDuff's Monument Walk (Golf driving range to Murrayshall Hill).	1.1	NO158254
SCON/24	39/24	Scone 200 Path: Parkfield House to Bonhard House Road.	0.3	NO147254

CP Code	RoW Code	Description of Path	Length (km)	Grid Ref
SCON/26		Path from Milkboy's Walk to Muirhall Farm Cottages.	0.7	NO138241
SCON/29	39/29	Nether Balgarvie: Bonhard Road to Scone Den.	0.3	NO141257
SCON/30	39/30	Harper Way, Scone to A93 at Smithy House.	0.8	NO127272
SCON/50	39/21B	Scone 200 Path: Murrayshill Path via Lynedoch Obelisk.	1.1	NO161254
SCON/52	39/3	Coronation Road at Pictonshill.	0.5	NO136253
SCON/105		Back path, Stormont Way Estate, Stormont Road to Catmoor Den.	0.7	NO128263
SCON/106		Birch Avenue to Annaty Burn Path.	1.1	NO128257
SCON/107		Catmoor Den from Georgina Place.	0.4	NO130263
SCON/108		Earn Road to Scone Wood.	0.4	NO131258
SCON/109		Quarrymill path on north side of Annaty Burn.	0.8	NO122252
SCON/116		Coronation Road in Deuchny Wood to Murrayshall Hill.	0.8	NO160248
SCON/122		Goshen Road to Scone Den at playground.	0.1	NO136257
SCON/123		A94 footway, Highfield Road, Scone to Morningside.	2.7	NO151274
SCON/124		Highfield Road from sub-station to Spoutwells Farmhouse.	0.2	NO136268
SCON/126		Muirward Wood main loop path.	2.1	NO143280

Scone & District Community Council (continued)

Number of Core Paths: 39

Length of Core Paths: 38 km

CP Code	RoW Code	Description of Path	Length (km)	Grid Ref
SCON/127		Muirward Wood north eastern link to Muirward Road.	0.5	NO148284
SCON/129		Waulkmill to Fishponds via Stormontfield.	1.3	NO105296
SCON/131		Stormontfield link to riverside path at Colenhaugh.	0.2	NO104297
SCON/132		Stormontfield Road to River Tay Path at Waulkmill.	0.1	NO106290
SCON/137		A94 footway, Cross Street, Scone to Langleybank.	0.4	NO133254
SCON/138		A93 footway, Quarrymill to Stormontfield Road.	1.8	NO119260
SCON/139		Stormontfield Road past race course to river.	1.4	NO107272
SCON/140		Riverside path, Scone Racecourse to Colenhaugh.	3.3	NO101283
SCON/141		Den of Balgarvie, from A94 at Muirward House to Bonhard Mill.	0.8	NO149270

Spittalfield & District Community Council

Number of Core Paths: 35

Length of Core Paths: 65 km

CP Code	RoW Code	Description of Path	Length (km)	Grid Ref
SPIT/2	33/2	Track from Lower Caputh to Blinkbonnie.	0.5	NO090400
SPIT/100		Gelly to Kingswood.	1.3	NO063382
SPIT/101		B867 to Murthly via Gelly.	4.0	NO079379
SPIT/102		Gelly Burn path to Douglasfield road.	0.7	NO092389
SPIT/103		Douglasfield path.	1.9	NO093378
SPIT/104		Douglasfield to Kingswood.	2.7	NO077388
SPIT/105		Birnam Wood from Bee Cottage.	0.6	NO050393
SPIT/106		Muir of Thorn Wood: north/south link near Cloven Stone.	1.2	NO075384
SPIT/107		Kingswood to Byres of Murthly.	0.6	NO061388
SPIT/108		Garden House to Roman Bridge.	1.4	NO062392
SPIT/109		Riverside path, Roman Bridge to B9099 at Gellyburn.	4.3	NO075397
SPIT/110		Kinclaven Lodge via Druids Park to B9099 at Broompark Crescent, Gellyburn.	1.2	NO098387
SPIT/111		Sewage Works path from Kinclaven Crescent.	1.0	NO106384
SPIT/113		Bee Cottage to Byres of Murthly.	0.6	NO055390
SPIT/114		Link from Rohallion path to Birnam Wood path over Court Hill.	0.3	NO050390
SPIT/115		Rohallion path, from Rohallion Cottage via Robin's Dam to Birnam Wood.	1.3	NO046391
SPIT/119		A984 (opposite B947) to Easter Caputh via Nether Aird & the River Tay.	5.1	NO120399
SPIT/121		Spittalfield to Culthill via Millhole.	2.2	NO101413
(continued)				<u> </u>

Spittalfield & District Community Council (continued)

Number of Core Paths: 35 Length of Core Paths: 65 km

CP Code	RoW Code	Description of Path	Length (km)	Grid Ref
SPIT/122		Millhole to A984 at Wester Drumatherty via Middle Gourdie.	2.7	NO110416
SPIT/124		Mains of Fordie to A984 at Thornton via Locholly.	3.0	NO082412
SPIT/125		Link path at Whirley from SPIT/124 to SPIT/126.	0.6	NO079415
SPIT/126		Craigend to A984 at Newtyle via Fordie Hill, Mill of Muckly.	5.0	NO070416
SPIT/128		A984 at Pond Cottage, by Stenton, to Dungarthill.	1.2	NO061409
SPIT/130		A984 at Caputh to Stralochy.	1.8	NO086407
SPIT/132		A984 (at lodge at Redgole Bank) to Nether Aird via Delvine.	2.1	NO121404
SPIT/135		Roadside link, North Wood, by minor road north of Meikleour.	0.3	NO156404
SPIT/136		South-west path, North Wood.	0.7	NO159400
SPIT/139		Spittalfield to Caputh via Braecock.	3.3	NO100402
SPIT/141		A984 footway, Caputh to Spittalfield.	2.2	NO098404
SPIT/142		B9099 footway, Caputh to Murthly.	2.2	NO093391
SPIT/143		Station Road footway, Murthly.	0.2	NO100383
SPIT/144		Carsie Bridge to Meikleour via Pleahillock & North Wood.	3.0	NO164405
SPIT/146		Chapel of Lethendy to Upper Gothens.	2.6	NO156415
SPIT/147		North Wood - northern path.	1.1	NO159404
SPIT/151		Riverside path, north-west from Victoria Cottage by Caputh Bridge.	1.8	NO081400

St Fillans Community Council

Number of Core Paths: 6

Length of Core Paths: 12 km

CP Code	RoW Code	Description of Path	Length (km)	Grid Ref
STFI/100		A85 (in LL&TTNP) north via Wester Glentarken to Glen Tarken.	0.7	NN667249
STFI/101		Tarken Lodge (LL&TTNP): Allt an Fhionn - Glen Tarken.	7.0	NN678258
STFI/103		Old railway, Dalchonzie to Tynreoch.	0.6	NN717231
STFI/105		Forest Track Glentarken Wood at Creag Gharbh (partly in LL&TTNP).	1.4	NN693247
STFI/106		Glentarken path via Jerusalem & Glentarken Wood to disused railway.	2.1	NN676249
STFI/107		Scree Path, St Fillans (partly in LL&TTNP).	0.6	NN694245



Stanley Community Council

Number of Core Paths: 24 Length of Core Paths: 32 km

CP Code	RoW Code	Description of Path	Length (km)	Grid Ref
STAN/7	38/7	Thistlebridge river access path.	0.4	NO107319
STAN/101		Five Mile Wood circuit - east.	1.3	NO089340
STAN/104		Stewart Tower Farm Cottages to opposite Patter Farm entrance.	1.9	NO095366
STAN/106		Airntully to B9099.	0.8	NO102357
STAN/107		Taymount Wood (B9099 - Kinclaven Crossing - South Kinclaven, south of Knockshinnan)	3.2	NO112358
STAN/111		North Wood (south) to Kinclaven.	2.0	NO140378
STAN/112		Murthly to Kinclaven Road by the river, Boatlands & Kercock.	2.9	NO118384
STAN/115		Disused railway, Campsielinn road to Ballathie rear access road.	4.4	NO129354
STAN/117		Stanley to Luncarty cycle route: Elisdon to Duchess Street via old gravel workings.	3.1	NO098317
STAN/118		Kinclaven church access route.	0.3	NO149383
STAN/120		Station Road to Shielhill.	0.4	NO110334
STAN/122		Ballathie Wood to Ballathie rear access road.	2.2	NO141367
STAN/123		Ballathie Wood eastern link path.	0.6	NO140365
STAN/124		North Wood (north).	1.3	NO137379
STAN/125		Taymount Wood: path north of Honeyhole Farm.	1.3	NO123368
STAN/132		Old Smiddy to Taymount Wood east & north.	0.6	NO127368
STAN/134		Campsie linn canoe access route.	0.1	NO119337

CP Code	RoW Code	Description of Path	Length (km)	Grid Ref
STAN/136		Link path from South Kinclaven road to disused railway near Taymount Mains.	0.4	NO121349
STAN/138		Shiel Hill path, Mill Street to Linn Road.	0.8	NO112333
STAN/139		Stanley footways: Mill Street & Station Road.	0.5	NO109332
STAN/140		Link to disused railway at Old Smiddy.	0.2	NO132363
STAN/142		Benchil Road to Five Mile Wood.	1.5	NO092330
STAN/148		Over Benchil Farm Cottage to Stanley- Luncarty cycle route.	0.7	NO096322
STAN/149		Stanley footways: King Street & Duchess Street.	0.8	NO107329



Tulloch Community Council

Number of Core Paths: 7

Length of Core Paths: 6 km

CP Code	RoW Code	Description of Path	Length (km)	Grid Ref
TULL/1	2/1	Towns Lade Walk: Auld Bond Road to Crematorium path.	0.5	NO092256
TULL/2	2/2	Tay & Almond Riverside path, railway bridge to Double Dykes. Sustrans route NCN77.	2.1	NO089262
TULL/4	2/4	Crematorium path, Crieff Road to Perth lade.	0.8	NO092252
TULL/51	2/1	Towns Lade Walk: Ruthvenfield Grove to A9.	0.3	NO090257
TULL/52	2/1	Towns Lade Cycleway: Crieff Road to Auld Bond Road.	2.3	NO101250
TULL/102		Old A9: Ruthvenfield Road to Almond Bridge.	0.3	NO095263
TULL/103		Link path to Lade at railway bridge.	0.2	NO099257

West Carse Community Council

Number of Core Paths: 28

Length of Core Paths: 26 km

		· ·		
CP Code	RoW Code	Description of Path	Length (km)	Grid Ref
WCAR/1	5/1	Riverside Walk: Walnut Grove via Sailing Club to A85.	1.0	NO135219
WCAR/3	39/3	Coronation Road: A90 at Burnfoot via Kinfauns north to Glencarse road.	1.4	NO164225
WCAR/5	44/5	Track in Cottown, from main road to track to Gallowflat.	0.3	NO205210
WCAR/7	43/7	Paddockmuir Wood to shoreline viewpoint.	0.8	NO211195
WCAR/19	39/19	Kinnoull Hill Bridleway: Corsiehill to west of Jubilee car park entrance.	0.4	NO142236
WCAR/20	39/20	Deuchny Wood Path, Jubilee car park to Coronation Road.	1.2	NO150237
WCAR/50	5/1	Riverside Walk: Lairwell via Willowgate Fishery to Bellwood Park	1.0	NO129219
WCAR/54	39/3	Coronation Road: A90 south to Pier Cottage & rail crossing.	0.3	NO163217
WCAR/55	39/3	Coronation Road near Binn Farm Cottage to Deuchny Wood.	1.8	NO156236
WCAR/56		A90 crossing Burnfoot to West Lodge. (39/3 Right of Way diversion).	0.7	NO165218
WCAR/106		Hunterhall Place to Inchyra road via Cairnie Mill.	1.2	NO188205
WCAR/109		Chance Inn to Paddockmuir Wood.	1.7	NO211205
WCAR/111		Cottown to Gallowflat.	0.4	NO207209
WCAR/117		Bridgetown Cottage circuit.	1.8	NO198223

West Carse Community Council (continued)

Number of Core Paths: 28 Length of Core Paths: 26 km

CP Code	RoW Code	Description of Path	Length (km)	Grid Ref
WCAR/118		Maddoch Road footway (main Road to Hunterhall Place).	0.6	NO193208
WCAR/119		Walnut Grove to Sailing Club north of railway.	0.6	NO135219
WCAR/120		Walnut Grove footway.	0.6	NO135220
WCAR/121		Jubilee car park via Kinnoull Tower to Kinnoull Hill Stone Table.	1.7	NO140231
WCAR/123		Kinnoull Hill Disabled route (south link).	0.2	NO140233
WCAR/124		Kinnoull Hill eastern route (centre of forest).	1.2	NO142232
WCAR/126		Bridgetown Cottage to Glendoick Road by Pow of Glencarse.	1.3	NO203226
WCAR/129		Footway beside new Inchyra road north of Manor Farm.	1.1	NO188208
WCAR/131		Deuchny Wood southern path.	3.1	NO150234
WCAR/132		Deuchny Wood central link path west of summit.	0.3	NO150236
WCAR/133		Deuchny Wood north western link to Coronation Road.	0.9	NO149241
WCAR/135		Deuchny Wood southern link to road near the Binn.	0.2	NO157230
WCAR/136		Kinnoull Hill link path at Greenknowe.	0.2	NO140236
WCAR/137		Coronation Road in Deuchny Wood to Murrayshall Hill.	0.7	NO155243

