COMPRISING SEVEN PRIMARY ROUTES IN AND AROUND 'THE LANG TOON', THE AUCHTERARDER PATH


trees, and open farmland that provides the backdrop to including burns, mixed woodland with some magnificent Auchterərder is surrounded by exceptional countryside,

work on the paths was instigated and carried out in Auchterarder for more users of all abilities. The initial

improve the condition and drainage of the core paths in

A local community group of volunteers established to

ОССИ СОВЕ РАТН УОLUNTEERS (АСРУ)





auchterardercorepaths

www.facebook.com/

conjunction with ACSR.



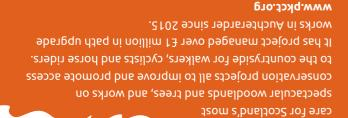
sqlad, sdladdool sbliud

РЕВТН АИР КІИROSS

, bnel of szeces zecesa to land,

PKCT is an independent charity

СОИИТRYSIDE TRUST (PKCT)



TRUST

COUNTRYSIDE

species and wildflowers plus numerous bird squirrels and butterflies be found. Roe deer, red abundance of wildlife to α sueam abisynuos doum os pniniojbA MILDLIFE

Аисћtегагder.

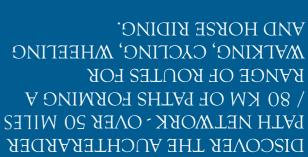




bnuore bne ni snosees edd αιε το be seen throughout

ANDAROUND EXDROBE IN

LHE FYNG LOON.



comprising the Auchterarder Path Network.

primary routes, plus other connecting link paths,

The map inside this leaflet shows details of seven

longest high street in Scotland of 1 1/2 miles / 2.4km.

Back in town, enjoy a range of shops and cafés along the ears out for an abundance of wild flowers and wildlife.

scenery and sounds of the countryside. Keep eyes and

ρητης οι τητουσή woodland all το τake in the stunning

out in rural landscapes, following routes beside farmland,

From 'The Lang Toon' of Auchterarder, you can quickly be



HOW TO GET THERE

Gleneagles Station is about 1 ³/₄ miles / 2.8 km from the

High Street. It takes about 1/2-1 hour to walk (including

crossing the A9 with great care) or about 10 minutes

visit **www.nationalrail.co.uk** or call Train Tracker on

There are several bus stops near routes within the path network, with bus services running around the town and further afield to Perth, Stirling, Crieff and beyond. For

more information about public transport timetables and journey planning, visit www.travelinescotland.com or call

by bus. For more information on train services,

TRAIN

03457 484950.

0871 200 2233.

CYCLE

BUS

AUCHTERARDER

Grampian mountains. The area offers a true escape from spectacular views of the Ochil Hills, Strathearn valley and

Gleneagles Hotel. Nestled in Strathearn, it is also home to the 5-star variety of cafes and restaurants for visitors to explore. High Street, Auchterarder offers unique shops and a Known today as 'The Lang Toon' due to the length of its

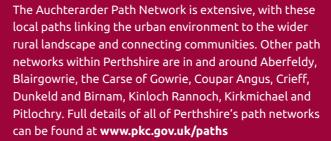
COUNTRYSIDE

the everyday bustle.



EXPLORE THE AUCHTERARDER







NETWORK OFFERS MORE THAN 50 MILES / 80 KM OF ROUTES FOR WALKERS, CYCLISTS AND HORSE RIDERS.



Distance to Auchterarder: Perth: 13 miles / 21 km Edinburgh: 44 miles / 71 km Glasgow: 46 miles / 74 km Aberdeen: 100 miles / 161 km

www.facebook.com/auchterardercorepaths

There are many cyclable routes in the area, but it is advisable to check CycleStreets to help plan your journey safely: www.cyclestreets.net. Ebikes are also available to hire in town (for free if a local resident) from Synergy Cycle Shop: www.synergycycles.cc or call 01764 664251.

WALK

Auchterarder benefits from connections to the extensive core path network in Perth and Kinross. For more information, visit www.pkc.gov.uk/corepathsmap

CAR

Auchterarder lies just off the A9 between Stirling and Perth. For Sat Navs, input PH3 1AA for the Crown Inn Wynd Car Park in the town centre. There are several electric vehicle charging points in the area. To find one, visit https://chargeplacescotland.org/cpmap/



This leaflet was delivered in collaboration with Smarter Choices Smarter Places, Perth & Kinross Countryside Trust and PK on the Go - SAVE MONEY, TIME AND HASSLE WHILE YOU TRAVEL www.pkonthego.co.uk

Enjoy Scotland's outdoors responsibly

take responsibility for your own actions respect the interests of other people care for the environment.



KNOW THE CODE **BEFORE YOU GO**



www.facebook.com/auchterardercorepaths

HERE IS A SELECTION OF LOCAL PATH FAVOURITES...

Paths can be chosen to suit individual interests, time constraints and levels of fitness or accessibility. Most can be linked to reveal a wide range of habitats and scenery, including hedgerows, woodlands, farmland and the Strathearn and Ochil Hills.

COMMON LOAN • • •

A great largely flat route (with exception of a long flight of steps at the southern end) between livestock fields and hedgerow. Two benches provide the perfect opportunity to savour the stunning view towards Craigrossie.

1/4 mile /

Allow

¼ hour

500 metres

Wide, smooth, flat stone	
path. One wide gate.	
48 steps at the southern	
end with bike ramp beside.	mode

Wide, s

Flat sealed surface beside Glenruthven mill leading to Abbey Road.

JOHNNY MATHEWS • •

A challenging route with steep and more gradual elevation along its length. It passes between livestock fields and oak woodland, crosses a railway line by an old stone bridge, and features rural landscape with scenic views and abundant bird species.

A wide, smooth, stone path	
with good drainage ditches.	
Some short stretches can	1
be damp after heavy rain.	st
Long section (70 metres) of	
steep climbing.	

¾ mile / 1.1 km Allow ¾ hr

BLACK ROAD 000

A valuable north / south link path within the town off Abbey Road. A gradual slope descending 20 metres passes behind the back of private gardens and is therefore sheltered and shaded in short stretches.

Mostly narrow, smooth, stone path in three sections. Some short uneven sections.







OAK WALK $\odot \odot \odot$

A much-loved, peaceful rural route at the northern edge of the town that connects with the wider path network. The path passes through woodland, over a burn by three small bridges, and reveals the Strathearn valley to the Grampian mountains.

Mostly earthen path. Several short, steep, uneven sections. One narrow kissing gate. One stile. Some stretches can be

½ mile / Allow moderate 1/2 hr

750 metres

muddy after rain and therefore unsuitable for prams, wheelchairs or walking aids.

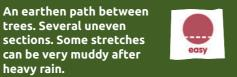
EASTHILL ROAD LINK PATH OOO

This short, low-level path through a strip of trees between two fields is a useful connection from Easthill Road to the Oak Walk path. It features an uneven slope and an informal bridge crossing over a ditch towards Oak Walk.

200 metres

Allow

¼ hr



AVENUE •••

A great largely low-level walk at the northern edge of the town meanders between fields, a ditch and hedgerow. It offers spectacular views towards the Grampian mountains and joins the Oak Walk and wider path network. Keep dogs under close control or on a lead.

Mostly narrow and uneven earthen path. Two wide self-closing gates due to sheep in the enclosure.

1⁄4 mile / 500 metres Allow 1⁄4 hr

PROVOST WALK - UPGRADED • •

An all access east / west link path featuring solar lights, several resting places with benches, mixed woodland, livestock fields, hedgerow and lovely views across to the Ochil Hills. Enjoy varied bird species, roe deer, red squirrels and other wildlife.

Mostly wide, smooth, flat, sealed surface path. Some zigzagged sections to reach the higher ground.



Some stretches can be muddy.